# Donagh-Moville Catchment Assessment 2010-2015 (HA 40)



## **Catchment Science & Management Unit**

**Environmental Protection Agency** 

September 2018

Version no. 3



# Preface

This document provides a summary of the characterisation outcomes for the water resources of the Donagh-Moville Catchment, which have been compiled and assessed by the EPA, with the assistance of local authorities and RPS consultants. The information presented includes status and risk categories of all water bodies, details on protected areas, significant issues, significant pressures, load reduction assessments, recommendations on future investigative assessments, areas for actions and environmental objectives. The characterisation assessments are based on information available to the end of 2015. Additional, more detailed characterisation information is available to public bodies on the EPA WFD Application via the EDEN portal, and more widely on the catchments.ie website. The purpose of this document is to provide an overview of the situation in the catchment and help inform further action and analysis of appropriate measures and management strategies.

This document is supported by, and can be read in conjunction with, a series of other documents which provide explanations of the elements it contains:

- 1. An explanatory document setting out the full characterisation process, including water body, subcatchment and catchment characterisation.
- 2. The Final River Basin Management Plan, which can be accessed on: <u>www.catchments.ie</u>.
- 3. A published paper on Source Load Apportionment Modelling, which can be accessed at: http://www.jstor.org/stable/10.3318/bioe.2016.22
- 4. A published paper on the role of pathways in transferring nutrients to streams and the relevance to water quality management strategies, which can be accessed at: <a href="http://www.jstor.org/stable/pdf/10.3318/bioe.2016.19.pdf">http://www.jstor.org/stable/pdf/10.3318/bioe.2016.19.pdf</a>
- 5. An article on Investigative Assessments which can be accessed at: <u>https://www.catchments.ie/download/catchments-newsletter-sharing-science-stories-june-</u> <u>2016/</u>

# **Table of contents**

1	Int	trodu	ction	. 1
2	W	ater b	oody status and risk of not meeting environmental objectives	. 2
	2.1	Sur	face water ecological status	. 2
	2.2 2.2	L.1 L.2	Rivers and Lakes Transitional and Coastal (TRaCs)	
	2.2	Gro	undwater status	. 6
	2.3	Risk	of not meeting surface water environmental objectives	. 6
	2.3 2.3	3.1 3.2	Rivers and Lakes Transitional and Coastal (TraC)	
	2.4	Risk	of not meeting groundwater quality objectives	. 6
	2.5	Pro	tected areas	. 8
	2.5 2.5 2.5 2.5	5.2 5.3	Drinking Water Protected Areas Bathing Waters Shellfish Area Nutrient Sensitive Areas	8 8
	2.5	5.5	Natura 2000 Sites	8
	2.6	Hea	vily modified water bodies	. 9
3	Sig	gnifica	ant issues in At Risk water bodies	. 9
4	Sig	gnifica	ant pressures	. 9
	4.1	Wa	ter bodies	. 9
	4.1 4.1		Rivers, Lakes, Transitional and Coastal (TraC) Groundwater	
	4.2	Pre	ssure types	10
	4.2 4.2 4.2 4.2 4.2 4.2 4.2	2.2 2.3 2.4 2.5 2.6	Agriculture Domestic Waste Water Urban Waste water Treatment Plants Other significant pressures Diffuse Urban Pressures Hydromorphology Extractive Industry	10 10 11 11 15
5	Lo	ad re	duction assessment	17
	5.1	Rive	er water body load reductions	17
	5.2	Tra	C load reductions	17
6	Fu	rther	Characterisation and Investigative Assessments	17
7	Ca	tchm	ent summary	18
8	Ar	eas fo	or Action	18
	8.1	Pro	cess	18

8	3.2	Outcomes of process	19
9	En	vironmental Objectives	20
		nowledgements	
10	ACK	diowiedgements	24

# **1** Introduction

The Donagh-Moville catchment includes the area drained by the River Donagh and all streams entering tidal water between Dunaff Head and Culmore Point, Co. Derry, draining a total area of 507 km<sup>2</sup>. The largest urban centre in the catchment is Carndonagh. The other main urban centre is Moville. The total population of the catchment is approximately 18,300 with a population density of 36 people per km<sup>2</sup>. The catchment is largely mountainous and is entirely underlain by metamorphic rocks that provide limited groundwater resources.

This catchment comprises the northern and eastern parts of the Inishowen Peninsula and is drained by several relatively small rivers which flow from the mountains in the centre of the peninsula. The Clonmany River drains the northern slopes of Raghtin More and Bulbin, flowing into the sea at Tullagh Bay. The River Straid drains the northern flanks of Slieve Snaght, flowing into the western side of Trawbreaga Bay.

The Donagh and Glennagannon Rivers flow north through the centre of the catchment past Carndonagh and into the eastern side of Trawbreaga Bay. The Malin Peninsula is drained by the Keenagh River flowing northwest and into the sea south of Malin Head.

Much of the north-eastern part of the Inishowen Peninsula is drained by the Culduff River, which flows in a clockwise spiral past Gleneely and into the sea at Culdaff bay. The southeastern part of the catchment is drained by a series of small rivers including the Aught, Cabry, Drung, Fad, Breedagh and Greencastle Rivers that run southeast from an upland ridge oriented parallel to the shoreline of Lough Foyle.

This catchment comprises six sub-catchments (Table 1, Figure 1) with 36 river water bodies, one lake, one transitional, five coastal water bodies, three which are common to other catchments, and two groundwater bodies. There are no heavily modified water bodies in the catchment. Several water bodies are shared with Northern Ireland.

Subcatchment ID	Subcatchment Name
40_1	Clonmany_SC_010
40_2	Glennagannon_SC_010
40_3	Malin[Stream]_SC_010
40_4	Culduff_SC_010
40_5	Greencastle_SC_010
40_6	BogstownRiver_SC_010

Table 1. List of subcatchments in the Donagh-Moville catchment

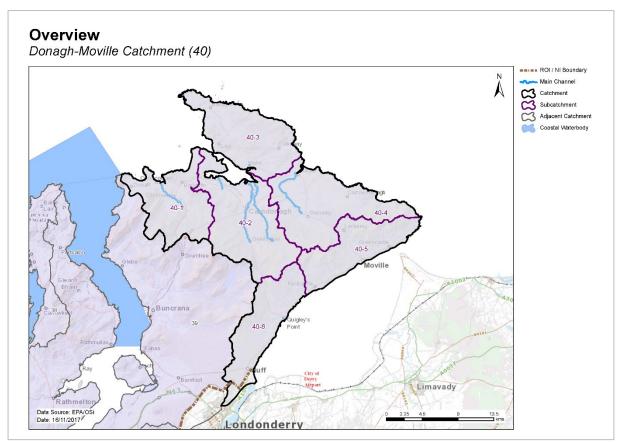


Figure 1. Location and subcatchments in the Donagh-Moville catchment

# 2 Water body status and risk of not meeting environmental objectives

## 2.1 Surface water ecological status

#### 2.1.1 Rivers and Lakes

- There were eight (22%) river and lake water bodies at Good or High status, and 16 (43%) at less than Good status in 2015 (Table 1). Thirteen (35%) river water bodies are unassigned.
- Four water bodies (3 rivers, 1 lake) have a High Ecological Status objective. In 2015, one water body was at High status, two at Good and one at Poor (Appendix 1, Figure 3).
- The numbers of river water bodies at each status class in 2007-09 and 2010-15 are shown in Figure 4, with the catchment-wide changes illustrated in Figure 6. Two river water bodies have improved and seven have deteriorated. There was no change in the status of the lakes.
- The Donagh-Moville catchment is comprised of several river water bodies rather than one main channel. The largest channels in the catchment are the Clonmany and Donagh Rivers, the variation in nutrient concentrations and loads in which are illustrated in Appendix 2.

### 2.1.2 Transitional and Coastal (TraCs)

- Of the six TraCs water bodies, one was at High status, with the remaining five being unmonitored (Table 2 and Figure 5).
- One of the TraC water bodies has a High Ecological Status objective, North-western Atlantic Seaboard (HAs 37;38). In 2015, this water body was at High status (Appendix 1, Figure 3).

• The numbers of TraCs water bodies at each status class in 2007-09 and 2010-2015 are shown in Figure 5.

	Number	2010-2015 Status							Risk Categories			
	of water bodies		Good	Mod	Poor	Bad	Un- assigned	Not at Risk	Review	At Risk		
Rivers	36	0	7	1	14	1	13	5	11	20		
Lakes	1	1	0	0	0	0	0	1	0	0		
TraCs	6	1	0	0	0	0	5	5	0	1		

Table 1. Summary of surface water body status and risk categories

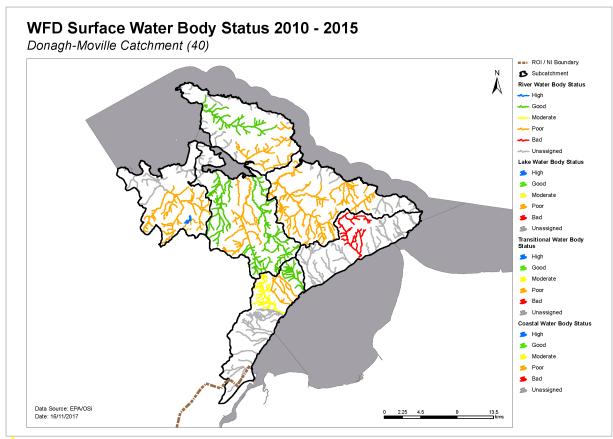


Figure 2. Surface water ecological status.

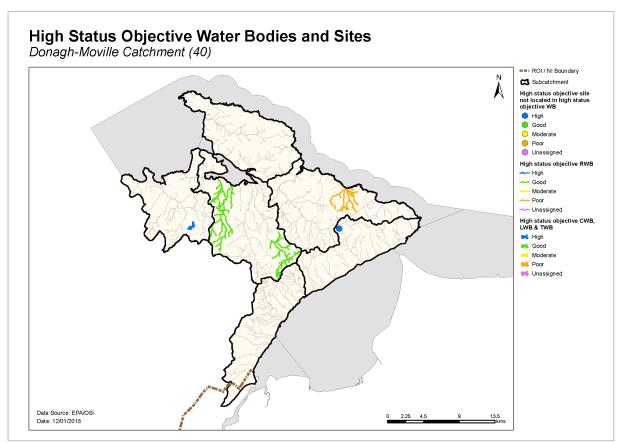


Figure 3. High ecological status objective water bodies and sites

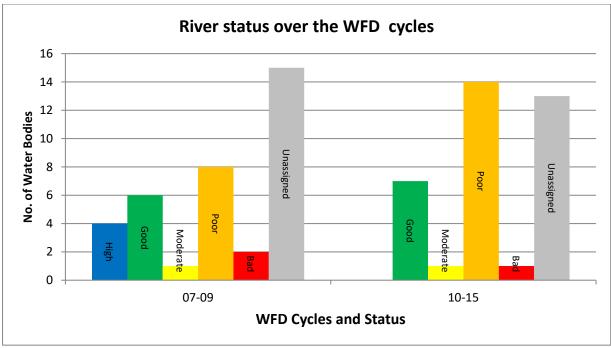


Figure 4. Number of rivers at each status class in 2007-2009 and 2010-2015

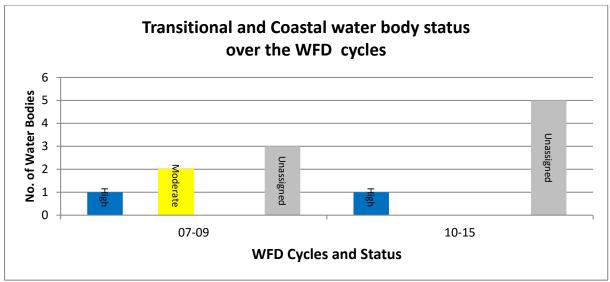


Figure 5. Number of transitional and coastal water bodies at each status class in 2007-2009 and 2010-2015

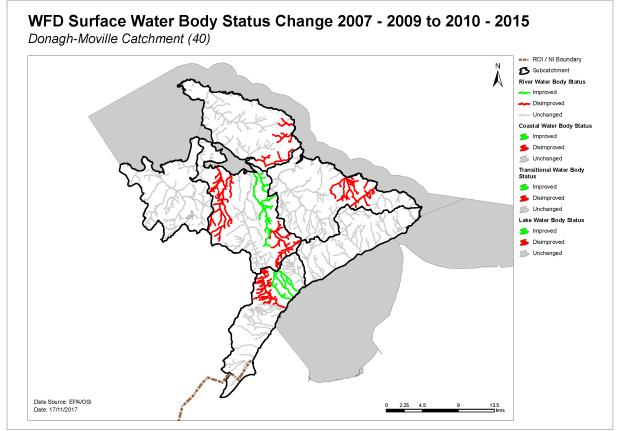


Figure 6. Surface water body status change from 2007-2009 to 2010-2015.

## 2.2 Groundwater status

• Both groundwater bodies in the catchment are classed as Good status and no changes occurred over the last WFD cycle (Table 3 and Figure 7).

Table 3. Summary of groundwater body status and risk

	Number	2010-20	015 Status	Risk Category			
	Number of water bodies	Good	Poor	Not at Risk	Review	At Risk	
Groundwater	2	2	0	2	0	0	

## 2.3 Risk of not meeting surface water environmental objectives

#### 2.3.1 Rivers and Lakes

- Five river water bodies and one lake water body are *Not at Risk* (Figure 7 and Table 1) and require no additional investigative assessment or measures to be applied, other than those measures that are already in place.
- Eleven river water bodies are in *Review*. This applies to eight river water bodies where more information is required and three river water bodies where measures have recently been implemented and improvements have not yet been realised.
- Twenty river water bodies in the catchment are At Risk of not meeting their water quality objectives. Measures will be needed in these water bodies to improve the water quality outcomes. Summary information for the At Risk water bodies is given in Appendix 3.

#### 2.3.2 Transitional and Coastal (TraC)

- Five of the six TraC water bodies are *Not at Risk* (Figure 7, Table 2) and require no additional investigative assessment or measures to be applied, other than those measures that are already in place.
- One water body is *At Risk* of not meeting its water quality objectives. Measures will be needed to improve the water quality outcomes.

## 2.4 Risk of not meeting groundwater quality objectives

• Both groundwater bodies are *Not at Risk* (Figure 8, Table 3) and require no additional investigative assessment or measures to be applied, other than those measures that are already in place.

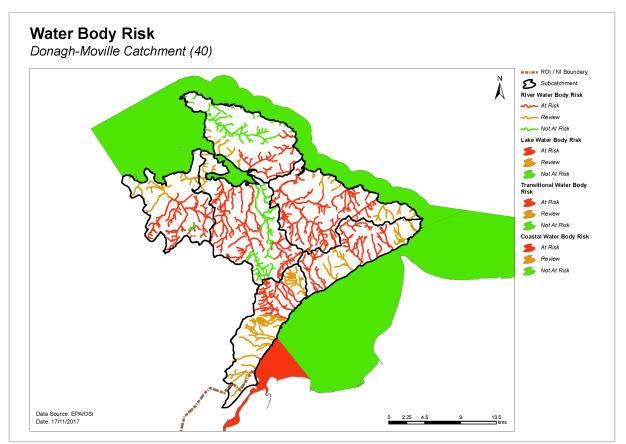


Figure 7. Surface water body risk.

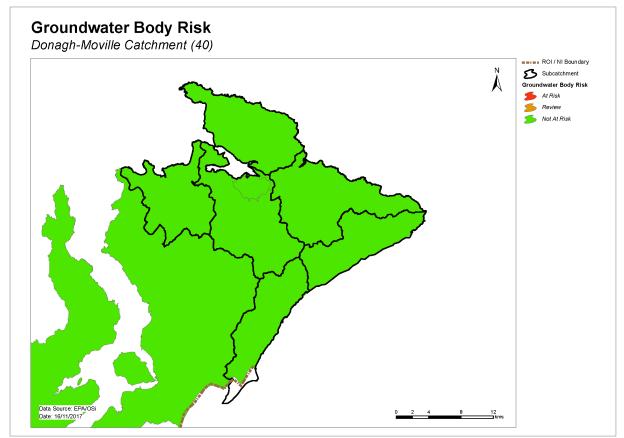


Figure 8. Groundwater body risk

## 2.5 Protected areas

#### 2.5.1 Drinking Water Protected Areas

- There are six drinking water schemes in total with nine abstractions in the Donagh-Moville Catchment, comprising the Carndonagh, Greencastle, Inishowen East and West, Culdaff and Gleneely supplies all owned by Irish Water. There are no private group water schemes in the catchment.
- Three of the drinking water abstractions are from groundwater bodies (Gleneely GWB, Carndonagh GWB and Greencastle GWB), one from a WFD lake Lough Fad or Fad Meendoran and one from the outlet of Lough Nastackan on the Culdaff river, and one from the Ballymacarthur Stream. The list of the public supplies and the associated water bodies is provided in Appendix 4.
- All sources were compliant with the standards for nitrate in 2015.
- All public sources were compliant with the standards for pesticides in 2015.
- All nine-drinking water protected areas had therefore met their WFD protected area objectives in 2015.

#### 2.5.2 Bathing Waters

• There are two designated marine bathing water areas in catchment. Both are in a satisfactory condition. The list of the bathing waters and the associated water bodies is provided in Table 4.

#### 2.5.3 Shellfish Area

• There is one designated shellfish area in the Donagh Moville catchment. The shellfish area is compliant with the relevant standards and there are no water quality issues of concern. The details on this shellfish water and the associated water bodies are provided in Table 5.

l	Bathing Water	Water Body Inters	Objective	met?	
Name Code		Name	Code	Yes	No
Stroove	IENWBWC230_0000_0100	North Atlantic Seaboard(HA40;02)	IE_NW_230_0000	1	
Culdaff	IENWBWC230_0000_0200	North Atlantic Seaboard(HA40;02)	IE_NW_230_0000	1	

#### Table 4. Bathing Waters in the catchment

#### Table 5. Shellfish Waters in the catchment

Shel	lfish Area	Water Body Inter	Objective met?		
Name	Code	Name	Code	Yes	No
Trawbreaga Bay	IEPA2_0043	North Atlantic Seaboard(HA40;02)	IE_NW_230_0000	~	

#### 2.5.4 Nutrient Sensitive Areas

• There are no designated Nutrient Sensitive Areas in the catchment.

#### 2.5.5 Natura 2000 Sites

- There are two Special Areas of Conservation (SACs) in the catchment, not all of which have water quality and/or quantity conservation objectives for their qualifying interests.
- The groundwater body (Lough Swilly GWB) with water dependent qualifying interests within these SACs has met its WFD Protected area objectives (Appendix 5).

- There are three Special Protected Areas (SPAs) in the catchment:
  - Lough Foyle SPA 004087
  - Malin Head SPA 004146
  - Trawbreaga Bay SPA 004034

As there are no specific water quality and quantity supporting conditions identified in the sitespecific conservation objectives for these SPAs, the intersecting water bodies are not assigned priority action for WFD protected area purposes in the second cycle.

## 2.6 Heavily modified water bodies

- There are no designated heavily modified water bodies (HMWBs) in the catchment.
- There are no designated artificial water bodies (AWBs) in the catchment.

# 3 Significant issues in At Risk water bodies

- Excess nutrients, mainly phosphorus but in some case ammonia, are the dominant issues in the rivers.
- Hydromorphological pressures are noted in the catchment, resulting in poor habitat quality.
- Impacts from phosphorus as well as specific pollutants have been identified as significant issues using Northern Ireland Environment Agency (NIEA) monitoring data.
- As there are no *At Risk* groundwater bodies, there are no significant issues associated with them.

## 4 Significant pressures

### 4.1 Water bodies

- Where water bodies have been classed as *At Risk*, by water quality or survey data, significant pressures have been identified.
- Figure 9 shows a breakdown of the number of *At Risk* water bodies in each significant pressure category.

#### 4.1.1 Rivers, Lakes, Transitional and Coastal (TraC)

- Significant pressures have been identified in 21 water bodies by the initial characterisation process, 13 of which have multiple pressures. The significant pressures will be refined as further characterisation is carried out.
- The significant pressure affecting the greatest number of water bodies is agriculture, followed by domestic waste water, urban waste water, other, diffuse urban, hydromorphological pressures and peat drainage/extraction.
- The significant pressures affecting the Foyle and Faughan estuaries are unknown.

#### 4.1.2 Groundwater

 As there are no At Risk groundwater bodies, there are no significant pressures associated with them.

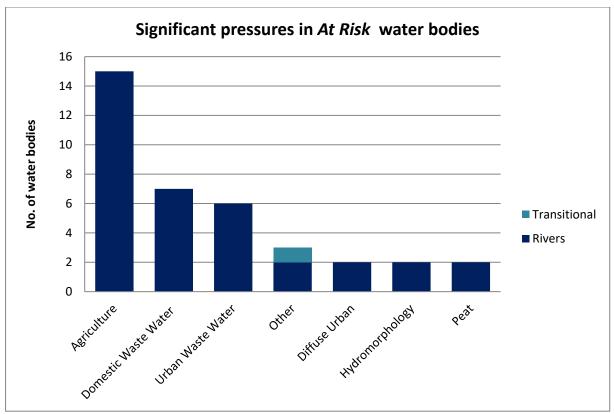


Figure 9. Significant pressures impacting on At Risk water bodies.

## 4.2 Pressure types

#### 4.2.1 Agriculture

Agriculture is a significant pressure in the catchment areas of 15 river water bodies. The water bodies affected by farming are shown in Figure 10. The issues related to farming in this catchment are mainly loss of phosphorus loss to surface waters from, for example, direct discharges; or runoff from yards, roadways or other compacted surfaces, or runoff from poorly draining soils. Sediment can also be a problem from land drainage works, bank erosion from animal access or stream crossings. The pollution impact potential map showing areas of relative risk for phosphorus loss from agriculture to surface water is given in Appendix 6.

### 4.2.2 Domestic Waste Water

 Domestic waste water treatment systems (septic tank systems) has been identified as a significant pressure in seven river water bodies located in subcatchments Clonmany (SC\_010), Glennagannon (SC\_010) and Malin [Stream] (SC\_010) (Figure 11). The impacts relate to unsuitable domestic waste water systems located on poorly draining soils with insufficient percolation. This has resulted in elevated nutrient concentrations in nearby watercourses.

#### 4.2.3 Urban Waste Water Treatment Plants

 Urban Waste Water Treatment Plants (WWTPs) and agglomeration networks have been identified as significant pressures in six At Risk river water bodies; details are given in Table 6 and Figure 12. Moville WWTP, which impacts Bredagh\_010, is scheduled to be upgraded by 2021.

Table 6. Waste Water Treatment Plants and agglomerations identified as Significant Pressures in *At Risk* water bodies and expected completion dates for associated upgrade works, where applicable.

			10-15 Ecological	Expected Completion
Facility name	Facility Type	Water Body	Status	Date
Moville	2,000 to 10,000			
D0212	p.e.	Bredagh_010	Bad	2021
Clonmany				
D0533	500 to 1,000 p.e.	Clonmany_020	Poor	N/A <sup>1</sup>
Gleneely				
A0368	< 500 p.e.	Culdaff_010	Poor	N/A <sup>1</sup>
Culdaff				
A0308	< 500 p.e.	Culdaff_020	Poor	N/A <sup>1</sup>
Carndonagh-Malin	2,001 to 10,000			
D0113	p.e.	Donagh_030 <sup>2</sup>	Poor	N/A <sup>1</sup>
Redcastle Housing				
Scheme				
A0494	< 500 p.e.	Fad (Redcastle)_010	Unassigned <sup>3</sup>	<b>N/A</b> <sup>1</sup>

#### 4.2.4 Other significant pressures

Unknown Anthropogenic

• The transitional water body Foyle and Faughan Estuaries has unknown anthropogenic pressure(s) and further investigative assessment will need to be undertaken. Figure 13.

#### Water Treatment

• One *At Risk* river Clonmany\_010, is impacted from discharges from the water treatment plant. Figure 14.

Waste

• One *At Risk* river Cabry\_010 is impacted by illegal waste dumping Figure 15.

#### 4.2.5 Diffuse Urban Pressures

 Diffuse urban pressures, caused by misconnections, leaking sewers and runoff from paved and unpaved areas, have been identified as a significant pressure in two river water bodies in the Greencastle\_SC\_010 subcatchment (Figure 16). This is a diffuse pressure from urban expansion in the Moville and Greencastle agglomerations with misconnections and lack of capacity in the existing system. This area is being considered under the Moville/Greencastle sewerage scheme, but no progress has been made to-date.

<sup>&</sup>lt;sup>1</sup> Currently not specified in improvement plans.

<sup>&</sup>lt;sup>2</sup> The agglomeration network, rather than the WWTP, has been identified as a significant pressure impacting Donagh\_030. <sup>3</sup>Ecological Status is not available for Fad (Redcastle)\_010, however, following discussions with Donegal County Council, this water body was deemed to be At Risk of not meeting its environmental objectives.

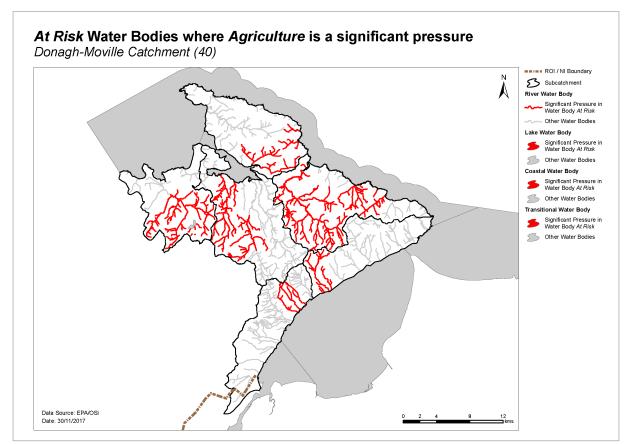


Figure 10. Water bodies that are At Risk and are impacted by agricultural activities

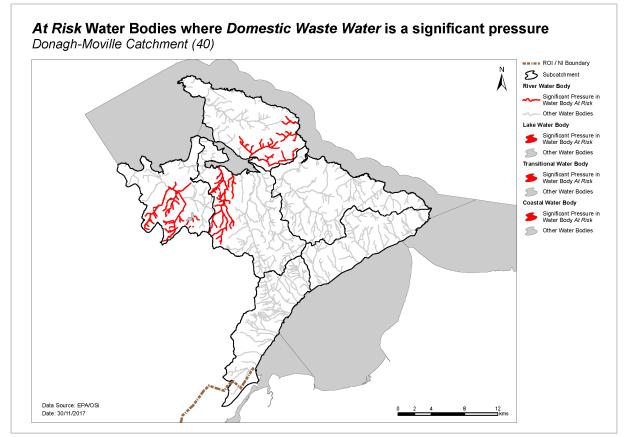


Figure 11. Water bodies that are *At Risk* and are impacted by domestic waste water treatment

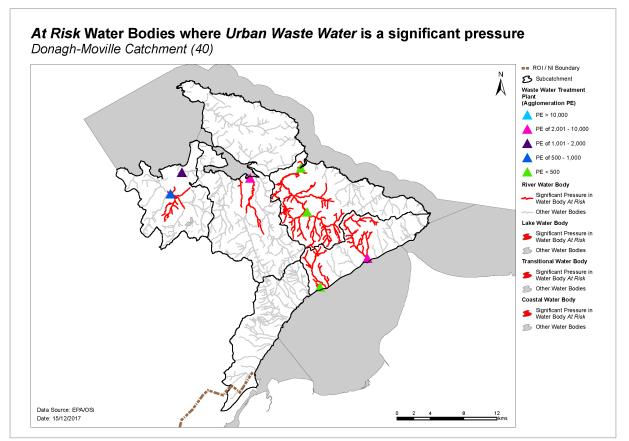


Figure 12. Water bodies that are At Risk and are impacted by urban waste water treatment systems

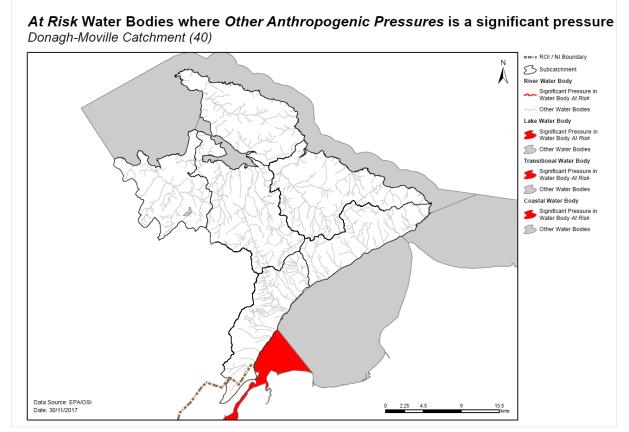


Figure 13. Water bodies that are At Risk and are impacted by other anthropogenic pressures

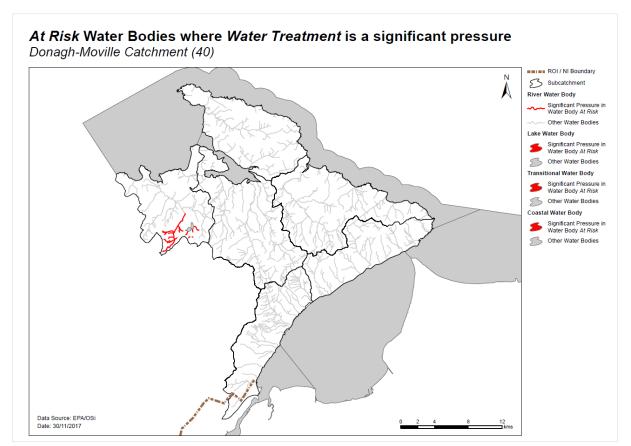


Figure 14. Water bodies that are *At Risk* and are impacted by water treatment

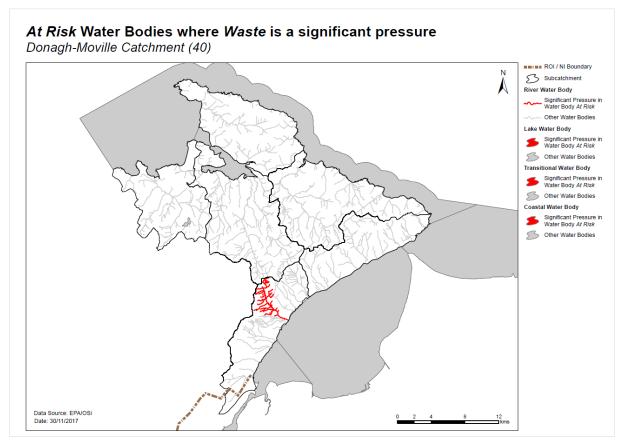


Figure 15. Water bodies that are *At Risk* and are impacted by waste

#### 4.2.6 Hydromorphology

 The topography and high rainfall within river water bodies (2) of the Glennagannon (SC40\_2) and Bogstown River (SC40\_6) subcatchments have contributed to high levels of fine sediment (Figure 17). In addition, the river water body within the Glennagannon subcatchment was subject to recent dredging.

#### 4.2.7 Extractive Industry

Peat

 Peat drainage and extraction have been identified as a significant pressure in two river water bodies in the Glennagannon (SC\_010) subcatchment (Figure 18), resulting in elevated ammonia concentrations and impacts by fine sediment.

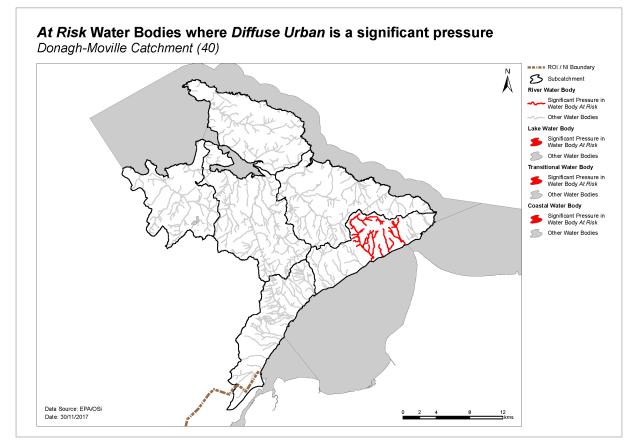


Figure 16. Water bodies that are At Risk and are impacted by diffuse urban pressures

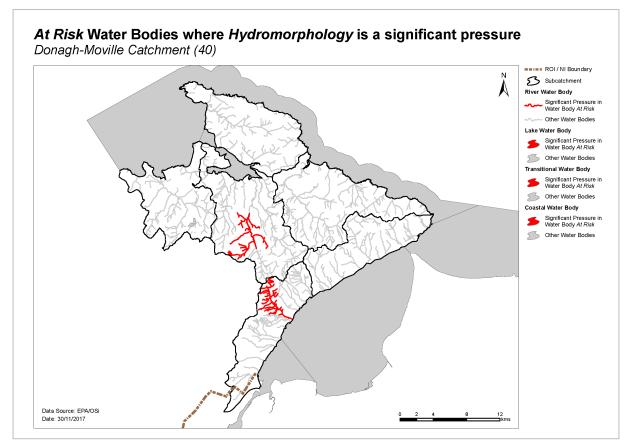


Figure 17. Water bodies that are At Risk and are impacted by hydromorphological pressures

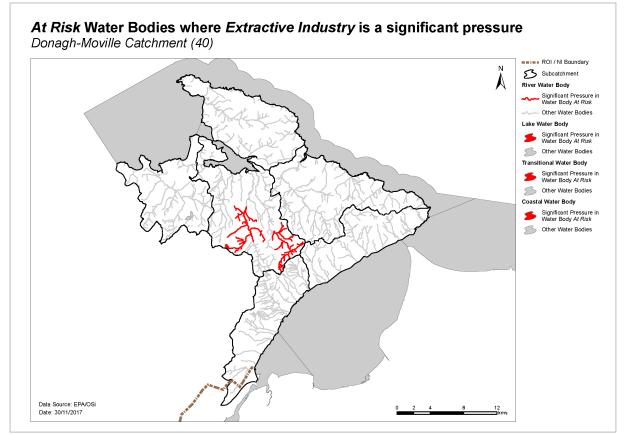


Figure 18. Water bodies that are *At Risk* and are impacted by peat drainage and extraction.

# 5 Load reduction assessment

## 5.1 River water body load reductions

- For water bodies where phosphorus monitoring data are available, the reduction in P load that would be required to bring the mean concentration back to the EQS of 0.035 mg/l as P, can be estimated using a simple method based on the average 2013 to 2015 concentration and the average flow, or the estimated 30<sup>th</sup> percentile flow (Q30) where flow data are not available. The relative load reductions are ranked on a national scale from Very High (>1 kg/Ha/y), to High (0.5-1 kg/Ha/y), to Medium (0.25-0.5 kg/Ha/y) to Low (<0.25 kg/Ha/y). Note that P load reductions may also be required in other water bodies, but without chemistry monitoring data a quantitative estimate cannot be calculated.</p>
- Water chemistry data were available for 14 of the 21 At Risk river water bodies in the Donagh-Moville catchment. Mean phosphorus concentrations were below the EQS in all of them which means that they did not require load reductions.

## 5.2 TraC load reductions

Some 18 estuaries in Ireland have been monitored on a continual basis since 1990 as part of Ireland's commitment under the Convention for the Protection of the Marine Environment of the North-East Atlantic (the Ospar Convention). This has shown that generally over the long term, nutrients have decreased but further reduction will be required in many cases to support Good Ecological Status. However, many estuaries have not been monitored to the same degree, and where monitoring data in insufficient, an ongoing programme of modelling has been undertaken to estimate potential nutrient load removal from contributing sub-catchments.

Different estuaries may require reductions in different nutrients. Further modelling work is required to determine precisely what load reductions are required, but in the interim, further monitoring will be carried out to assess the improvements resulting from various planned measures, and to confirm the nature of the issues.

The Foyle and Faughan Estuary has been placed At Risk based on the status assigned by the NIEA with elevated phosphate concentrations identified as the significant issue. The load reduction needed in the Foyle and Faughan estuary, which is a cross border estuary, is currently unknown and will require further assessment.

# 6 Further Characterisation and Local Catchment Assessments

- Further characterisation through local catchment assessments is needed in 21 At Risk water bodies to refine the understanding of the significant pressures at the site/field scale so that specific and targeted measures can be identified
- Further characterisation through local catchment assessments is needed in 11 *Review* water bodies to refine the understanding of the significant pressures at the site/field scale so that specific and targeted measures can be identified. Brief definitions on the 101 assessment scenarios are given in Appendix 7.

Table 7. Investigative Assessment Allocation for *At Risk* and *Review* River and Lake water bodies in the Catchment.

Risk	IA 1	IA 2	IA 3	IA 4	IA 5	IA 6	IA 7	IA 8	IA 9	IA 10	Total
At Risk	12	0	0	0	4	2	5	2	0	0	25
Review         5         0         6         0         1         0         0         0         0         12											12
Note water b	odies ma	y have mult	iple categor	ies of Local	Catchment	Assessment	s				

# 7 Catchment summary

- Of the 36 river water bodies, 20 are *At Risk* of not meeting their WFD objective.
- There are no lake water bodies At Risk.
- Three of the *At Risk* river water bodies are High Ecological Status (HES) objective water bodies that are not meeting their HES objective.
- Excess nutrients, mainly phosphorus but in some case ammonia, are the dominant issues in rivers. Many these cases relate to excess phosphorus leading to eutrophication, primarily from waste water sources, both urban waste water plants and domestic waste water and agricultural sources.
- There is one transitional water body to the south-west, the Foyle and Faughan Estuary, is assigned Moderate status by NIEA and, thus, this transitional water body is At Risk of not meeting their WFD objective. Phosphate and priority substances are the issues affecting status. The dominant source of phosphorus is the riverine inputs from the freshwater environment of this catchment. Therefore, the significant pressures recorded for river and lake water bodies also apply to the transitional water body.
- There are no *At Risk* groundwater bodies.

## 8 Areas for Action

The characterisation outcomes described above have highlighted that there is significant work to do in the catchment to protect and restore water quality, and meet the objectives of the WFD. During the development of the draft river basin management plan it became apparent that there would be a need to prioritise areas for collective action so that the best return on investment could be achieved. 190 Areas for action have been selected nationally in a process as described below. There are 5 areas for action in the Donagh/Moville catchment.

### **8.1 Process of Selection**

Following the publication of the draft river basin management plan in early 2017, the EPA and the Local Authority Waters and Communities Office (LAWCO) jointly led a collaborative regional workshop process to determine where, from a technical and scientific perspective, actions should be prioritised in the second cycle. The prioritisation process was based on the priorities in the draft river basin management plan, the evidence from the characterisation process, and the expertise, data and knowledge of public body staff with responsibilities for water and the different pressure types. The recommended areas for action selected during the workshops were then agreed by the Water and Environmental Regional Committees.

The recommended areas for action are an initial list of areas where action will be carried out in the second cycle. All water bodies that are *At Risk* still however, need to be addressed. As issues are

resolved, areas for action will be removed from the list and new areas will be added. If additional monitoring shows that new issues have arisen, new areas may become a priority and may need to be added to the work programme. The initial list of areas for action is not therefore considered as a closed or finite list; it simply represents the initial areas where work will be carried out during the second WFD planning cycle from 2018 to 2021.

# 8.2 Outcomes of process

The outcomes for the Donagh Moville catchment are summarised below.

- Five recommended areas for actions (Table 8, Figure 19) were selected.
- These are the Roosky, Donagh, Clonmany, Malin and Lough Nastackan.
- These include 13 At Risk and one Review river water bodies.
- There are no At Risk or Review groundwater bodies in the catchment.

A remaining eighteen *At Risk* and *Review* surface water bodies were not included in the recommended areas for action for the second cycle. The distribution of these is presented in Figure 20. These include:

- seventeen river water bodies seven At Risk and ten Review, and
- one *At Risk* transitional water body.

Recommended area for action	Number of water bodies	SCs	Local authority	Benefit
Roosky	2	40_6	Donegal	<ul> <li>One deteriorated water body.</li> <li>Possibility to build on the improvement in Status of one water body.</li> <li>Small geographical area.</li> <li>Multiple pressures that can be investigated at the same time.</li> </ul>
Donagh	2	2 40_2 Donegal water body. • Starting in the He		<ul><li>Starting in the Headwaters.</li><li>Multiple pressures incorporating both rural and</li></ul>
Clonmany	lonmany 5 40_		Donegal	<ul> <li>Similar pressures and issues in all water bodies in the subcatchment.</li> <li>Whole subcatchment action area starting from the headwaters.</li> <li>Build on improvements in the Clonmany WWTP.</li> </ul>
Malin	3	40_3	Donegal	<ul> <li>Two deteriorated water bodies both of which have previously been Good status.</li> <li>Same multiple significant pressures in the deteriorated water bodies selected in this action area.</li> </ul>

### Table 8. Recommended Areas for Action in the Donagh Moville Catchment

Lough Nastackan	2	40_4	Donegal	<ul> <li>Two deteriorated water bodies.</li> <li>One of the deteriorated water bodies has a High Ecological Status objective.</li> <li>Both deteriorated water bodies were previously at High status.</li> <li>Individual water bodies with no inflowing water bodies.</li> <li>Same single significant pressure in both water bodies.</li> </ul>
--------------------	---	------	---------	---

# 9 Environmental Objectives

# 9.1 Surface Water

- Assuming resources are available and actions are taken in the recommended areas for action, of the 13 At Risk river water bodies, it is predicted that 10 (77%) will improve by 2021 and three (23%) will achieve their objective by 2027.
- For the one *Review* river water body, the absence of information on this water body means that there is no scientific basis to quantify an environmental objective date, and therefore a 2027 date is set for this water body, see Table 10.

	,				
Risk	No. of Water	No. of WBs for	No. of WBs for 2027		
Category	Bodies	2021 Improvement	Status Improvement		
Rivers					
At Risk	13	10	3		
Review	1	0	1		
Total	14	10	4		

Table 10. Environmental objective dates for water bodies in the Areas for Action

- Eleven surface water bodies have met their 2015 environmental objective.
- As action is not yet planned to be taken in the remaining eight *At Risk* surface water bodies, a 2027 date is applied to all eight of the water bodies.
- For the 10 *Review* surface water bodies, the absence of information on these water bodies means that there is no scientific basis to quantify an environmental objective date and therefore a 2027 date is applied, see Table 11.

Table 11. Environmental objectives dates in the *At Risk* and *Review* surface water bodies not included in Areas for Action

Risk	No. of Water	No. of WBs for	No. of WBs for 2027
Category	Bodies	2021 Improvement	Status Improvement
Rivers			
At Risk	7	0	7
Review	10	0	10
TraC's			
At Risk	1	0	1
Review	0	0	0
Total	18	0	18

# 9.2 Groundwater

• Both groundwater bodies in the catchment are Good status and, therefore, have met their environmental objectives.

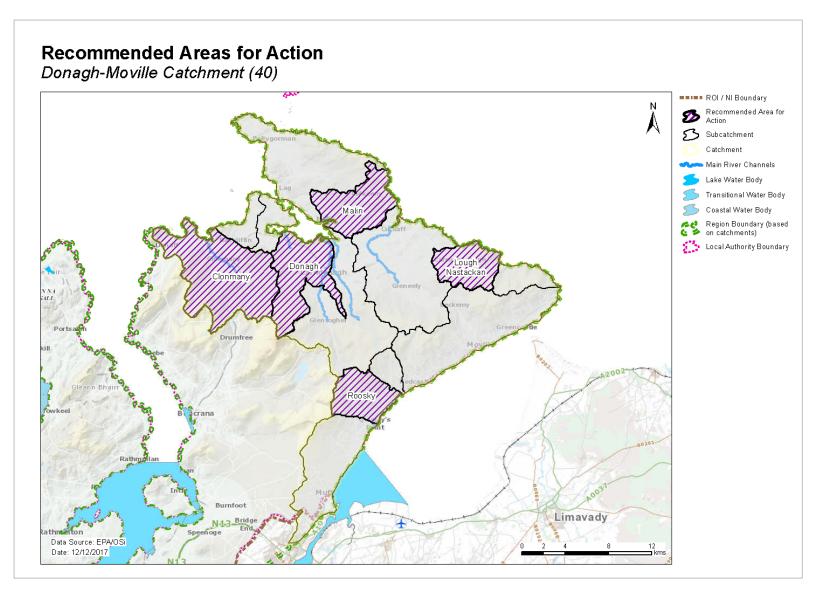


Figure 19. Location of Recommended Areas for Action in the Donagh-Moville Catchment

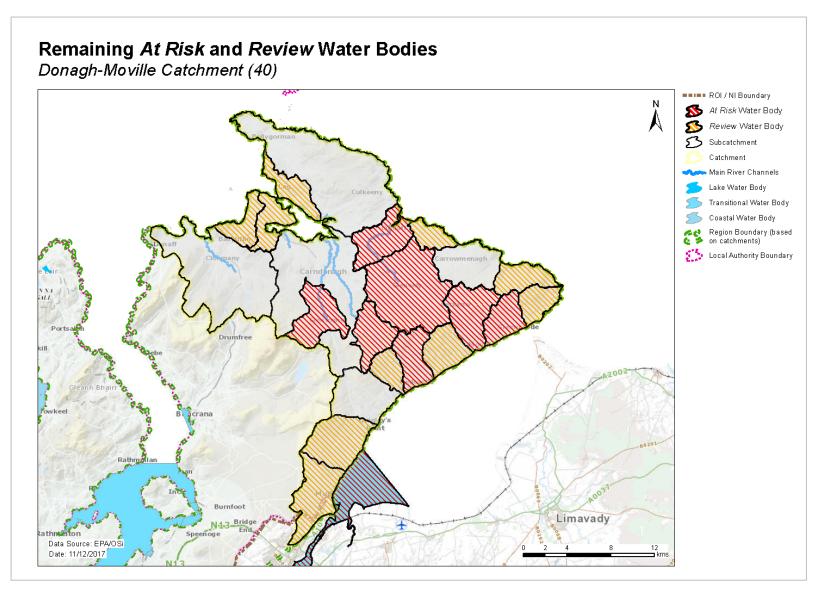


Figure 20. Location of At Risk and Review water bodies located outside Recommended Areas for Action in the Donagh-Moville Catchment

# **10** Acknowledgements

This Donagh-Moville Catchment Assessment (Version 2) has been produced by the Catchment Science & Management Unit, EPA, with the assistance of the following:

- Donegal County Council.
- Local Authorities Waters & Communities Office.
- Loughs Agency.
- Irish Water.
- Inland Fisheries Ireland.
- RPS Group.
- Ecological Monitoring & Assessment Unit, EPA.
- Hydrometric & Groundwater Section, EPA.
- Informatics Section, EPA.
- Laboratories, EPA.
- Office of Environmental Enforcement, EPA.
- Northern Ireland Environment Agency.
- DAFM Agriculture.
- DAFM Forest Service.
- Coillte.
- Teagasc.
- Health Service Executive.
- National Parks and Wildlife Service.
- Loughs Agency.
- National Federation of Group Water Schemes.
- Office of Public Works.

# Appendix 1 High ecological status objective water bodies

Water body/ Site	Туре	Codes	2015 Status
GLENNAGANNON_010	River	IE_NW_40G010015	Good
STRAID_010	River	IE_NW_40S010400	Good
LOUGH NASTACKAN			Poor
STREAM_010	River	IE_NW_40L030400	
Fad Meendoran	Lake	IE_NW_40_2	High
North-western		IE_NW_100_0000	High
Atlantic Seaboard			
(HAs 37;38)	Coastal		

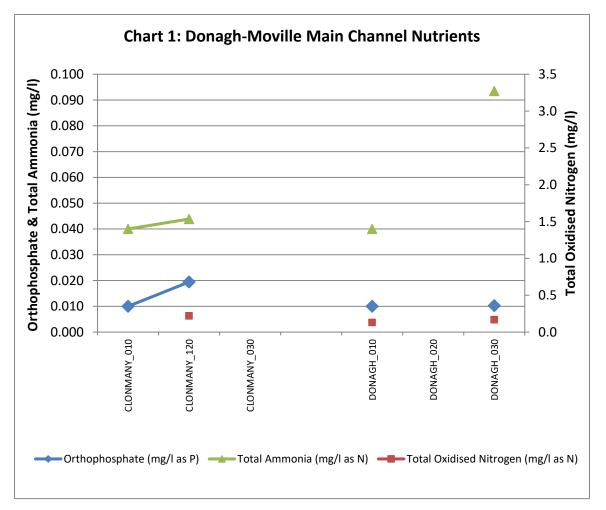
# Appendix 2 Catchment Scale Nutrient concentrations and in-stream loads

The results of the water quality assessment for the Donagh-Moville catchment main channels are illustrated in Chart 1.

Along the Clonmany and Donagh Rivers, orthophosphate concentrations are well below the EQS (0.035mg/l) at all water bodies where data is available, ranging from 0.010 to 0.019mg/l. Orthophosphate increases slightly from CLONMANY\_010 to CLONMANY\_020, while concentrations in the Donagh show no spatial trend.

Total oxidised nitrogen (TON) concentrations only marginally exceed the limits of detection in both rivers with values consistently below 0.5mg/l at all water bodies where data is available. The TON threshold for drinking water (2.6mg/l) is not exceeded.

Ammonia concentrations in the Clonmany and Donagh Rivers range from 0.040 to 0.094mg/l. In the Clonmany, no observable spatial trend is evident. In the Donagh, a significant spike of 0.094mg/l is observed at DONAGH\_030, which exceeds the EQS for ammonia (0.065mg/l).



Subcatchment code	Water body code	Water body name	Water body type	Risk	Ecological Status 07-09	Ecological Status 10-15	High Ecological Status Objective Water Body Y/N	Significant Pressures	Date to Meet Environmental Objective	Recommended Area for Action Name
40_1	IE_NW_40A090780	Ardagh 40_010	River	Review	Unassigned	Unassigned	N		2027	
40_1	IE_NW_40C010300	Clonmany_030	River	Review	Unassigned	Unassigned	N		2027	Clonmany
40_1	IE_NW_40B010200	Ballyhallan_010	River	At Risk	Poor	Poor	N	Ag,DWW	2021	Clonmany
40_1	IE_NW_40C010100	Clonmany_010	River	At Risk	Poor	Poor	N	Ag,DWW,Other	2021	Clonmany
40_1	IE_NW_40C010200	Clonmany_120	River	At Risk	Poor	Poor	N	Ag,DWW,UWW	2027	Clonmany
40_1	IE_NW_40C040400	Cloontagh_010	River	At Risk	Poor	Poor	N	Ag	2021	Clonmany
40_2	IE_NW_40R020770	Rashenny 40_010	River	Review	Unassigned	Unassigned	N		2027	
40_2	IE_NW_40D010100	Donagh_020	River	At Risk	Unassigned	Poor	N	Ag,Hymo,Peat	2027	
40_2	IE_NW_40D010400	Donagh_030	River	At Risk	Poor	Poor	N	UWW	2027	Donagh
40_2	IE_NW_40G010015	Glennagannon_010	River	At Risk	High	Good	Y	Peat	2027	
40_2	IE_NW_40S010400	Straid_010	River	At Risk	High	Good	Y	Ag,DWW	2021	Donagh
40_3	IE_NW_40B200980	Ballycramsy_010	River	Review	Unassigned	Unassigned	N		2027	
40_3	IE_NW_40B030400	Ballyboe_010	River	At Risk	Good	Poor	N	Ag,DWW	2021	Malin
40_3	IE_NW_40M010200	Malin Stream_010	River	At Risk	Poor	Poor	Ν	Ag,DWW	2021	Malin
40_3	IE_NW_40P020200	Portaleen_010	River	At Risk	Good	Poor	N	Ag,DWW	2021	Malin
40_4	IE_NW_40C720780	Crocklummon_010	River	Review	Unassigned	Unassigned	N		2027	
40_4	IE_NW_40R040490	Redford_Glebe_010	River	Review	Unassigned	Unassigned	N		2027	
40_4	IE_NW_40C020100	Culdaff_010	River	At Risk	Poor	Poor	N	Ag,UWW	2027	
40_4	IE_NW_40C020150	Culdaff_020	River	At Risk	Poor	Poor	Ν	Ag,UWW	2027	
40_4	IE_NW_40L010200	Long Glen_010	River	At Risk	High	Poor	Ν	Ag	2027	Lough Nastackan
40_4	IE_NW_40L030400	Lough Nastackan Stream_010	River	At Risk	High	Poor	Y	Ag	2021	Lough Nastackan
40_5	IE_NW_40C150980	Cooly 40_010	River	Review	Unassigned	Unassigned	N		2027	
40_5	IE_NW_40C210960	Carrowhugh_010	River	Review	Unassigned	Unassigned	N		2027	
40_5	IE_NW_40F010300	Fad (Redcastle)_010	River	At Risk	Unassigned	Unassigned	N	Ag,UWW	2027	
40_5	IE_NW_40B020400	Bredagh_010	River	At Risk	Bad	Bad	N	DU,UWW	2027	
40_5	IE_NW_40G020400	Greencastle_010	River	At Risk	Unassigned	Unassigned	N	DU	2027	
40_6	IE_NW_40A010930	Aught 40_010	River	Review	Unassigned	Unassigned	N		2027	
40_6	IE_NW_40A080820	Ardmore 40_010	River	Review	Unassigned	Unassigned	N		2027	
40_6	IE_NW_40C030200	Cabry_010	River	At Risk	Good	Moderate	N	Hymo,Other	2021	Roosky
40_6	IE_NW_40D020200	Drung_010	River	Review	Good	Good	N		2027	

# Appendix 3 Summary information on *At Risk* and *Review* surface water bodies

Subcatchment code	Water body code	Water body name	Water body type	Risk	Ecological Status 07-09	Ecological Status 10-15	High Ecological Status Objective Water Body Y/N	Significant Pressures	Date to Meet Environmental Objective	Recommended Area for Action Name
40_6	IE_NW_40R010300	Roosky_010	River	At Risk	Bad	Poor	N	Ag	2021	Roosky
40_6	UKGBNI5NW250010	Foyle And Faughan Estuaries	Transitional	At Risk	Moderate	Unassigned	Ν	Other	2027	

Ag: Agriculture

DWW: Domestic Waste Water

For: Forestry

Hymo: Hydromorphology

Ind: Industry

Note: Significant Pressures for Review water bodies have not been included as they will need to be confirmed as part of an Investigative Assessment.

**Protected Area:** If a water body is one or more of the following: Drinking Water Protected Area; Bathing Water; Shellfish Area; Nutrient Sensitive Area or; a Natura 2000 site with a water dependent qualifying interest with a water quality and/or quantity conservation objective, then it has been highlighted as a protected area in this table.

M+Q: Mines and Quarries

Peat: Peat Drainage and Extraction

DU: Diffuse Urban

UWW: Urban Waste Water

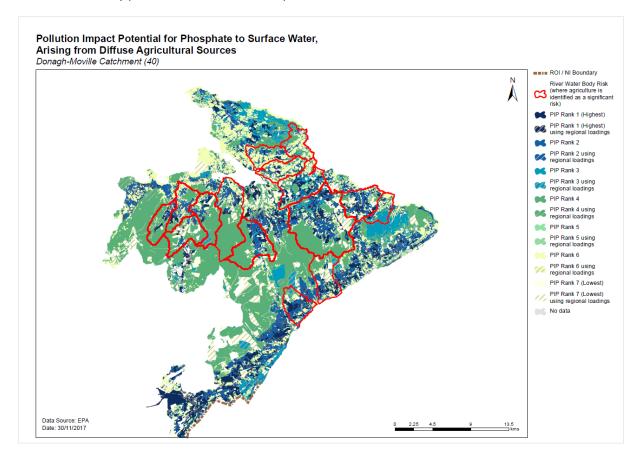
Scheme Code	Scheme Name	Water Body	Water Body Code
0600PRI3011	Gleneely 1	Gleneely 1	IEGBNI_NW_G_050
	Carndonagh, Mixed Supply	Carndonagh GWB	
0600PUB1007	Tir Na League Borehole 1		IE_NW_G_078
	Carndonagh, Mixed Supply	Carndonagh GWB	
0600PUB1007	Tir Na League Borehole 2		IE_NW_G_078
	Carndonagh, Mixed Supply	Carndonagh GWB	
0600PUB1007	Tir Na League Borehole 3		IE_NW_G_078
	Greencastle	Greencastle GWB	
0600PUB1015	Stream At Ballymacarthur		IEGBNI_NW_G_050
	Inishowen East		
0600PUB1022	Lough Nastackan	Inishowen East Culdaff	IE_NW_40C020100
	Culdaff		
0600PUB1118	Culdaff Borehole 1	Culdaff	IEGBNI_NW_G_050
	Culdaff		
0600PUB1118	Culdaff Borehole 2	Culdaff	IEGBNI_NW_G_050
	INISHOWEN WEST	Fad Meendoran - Lough	
0600PUB1005	Fad Meendoran - Lough Fad	Fad	IE_NW_40_2

# Appendix 4 Drinking water supplies in the catchment

SAC Name	Relevant Qualifying interests	Target status	Water body type	Water bodies	Status (risk)	Prioritise ?	Code	Survey data?
North Inishowen Coast SAC		Good GW		Lough Swilly	Good		IEGBNI_NW_G_05	
002012	21A0	level	Groundwater	GWB	(NAR)	No	9	Yes
Magheradrumman Bog SAC								
000168	None							

# Appendix 6 Pollution Impact Potential (PIP) Map for Phosphorus

For areas where agriculture is deemed as the significant pressure, areas of high risk to surface water can be targeted. The map below shows relative risk of loss of phosphorus to surface water. The risk of phosphorus losses is strongly correlated on whether the land is poorly draining or free draining and the loadings applied i.e. significant loadings applied on poorly draining areas result in a high potential risk to surface water. However, this figure does not imply that actual losses from these areas are occurring but is a useful tool for informing where resources should be focused (i.e. by allowing high risk areas to be identified and prioritised for further investigation). PIP maps are available online at a scale of 1:20,000 and can be accessed by public bodies via the EDEN process.



# Appendix 7 Local Catchment Assessment Categories

Category	Assessment & Measures Evaluation Details
IA1	Further information provision (e.g. from IFI, LAs, EPA)
IA2	Point source desk-based assessment
IA3	Assessment of unassigned status water bodies, requiring field visit(s)
IA4	Regulated point sources, requiring field visit/s
IA5	Stream (catchment) walk to evaluate multiple sources in a defined (1 km) river stretch (used as the basis for estimating resource requirements)
IA6	Stream (catchment) walk in urban areas
IA7	Stream (catchment) walk along >1 km river stretches
IA8	Stream (catchment) walk along high ecological status (HES) objective rivers
IA9	Lakes assessment, requiring field visits
IA10	Groundwater assessments, requiring field visits