3rd Cycle Draft Bandon Ilen Catchment Report (HA 20)



Catchment Science & Management Unit

Environmental Protection Agency

August 2021

Version no. 1



Preface

This document provides a summary of the water quality assessment outcomes for the Bandon Ilen Catchment, which have been compiled and assessed by the EPA, with the assistance of the Local Authority Waters Programme (LAWPRO), local authorities and RPS consultants to inform the draft 3rd Cycle River Basin Management Plan. The information presented includes status and risk categories of all waterbodies, details on protected areas, significant issues, significant pressures, source load apportionment modelling and load reduction assessments for nutrients where applicable, an overview of the 2nd Cycle Areas for Action and a list of proposed 3rd Cycle Areas for Action. These characterisation assessments are largely based on information available to the end of 2018, including the WFD Status Assessment for 2013-2018. Protected Area assessments are based on water quality information up to 2018 for Natura 2000 and Salmonid Waters; 2019 for Drinking Water; and 2020 for Nutrient Sensitive Areas and Bathing Waters.

The purpose of this draft report is to provide an overview of the situation in the catchment, draw comparison between Cycle 2 and Cycle 3, and help support the draft River Basin Management Plan 2022-2027 consultation process. Once the consultation process is completed the report will be finalised to reflect any changes and comments made as a result of the consultation process.

Water Framework Directive	 key dates and terminology
Cycle 2 – EPA Characterisation and Assessment	Characterisation and assessment to inform the Cycle 2 RBMP was largely based on 2010-2015 WFD monitoring data.
Cycle 2 Catchment Assessments	Catchment Assessments based on the Cycle 2 characterisation and assessment were published in September 2018.
2 nd Cycle River Basin Management Plan (RBMP) 2018-2021	This plan was for WFD Cycle 2 which runs from 2016-2021. This RBMP was published late, with this plan covering 2018-2021.
2 nd Cycle Areas for Action	These 189 Areas for Action were selected under the RBMP 2018-2021
Cycle 3 -EPA Characterisation and Assessment	Cycle 3 runs from 2022-2027. Assessments to inform the Cycle 3 RBMP is largely based on 2013-2018 WFD monitoring data. This is the latest WFD monitoring assessment period for which all data are available.
Cycle 3 Catchment Assessments	Catchment Assessments based on the Cycle 3 characterisation and assessment were published in August 2021.
3 rd Cycle River Basin Management Plan 2022- 2027	This draft RBMP is for WFD Cycle 3 which runs from 2022-2027. Public consultation on this plan by the DHLGH and LAWPRO is taking place in late 2021 and early 2022.
3 rd Cycle Recommended Areas for Action – Protection/ Restoration/Projects	These recommended Areas for Action have been identified in the draft RBMP 2022-2027 and feedback can be given in the public consultation on this plan. They fall into 3 categories – Areas for Protection, Areas for Restoration and Catchment Projects.

Table of Contents

1	Introduction6							
2	Wa	terbody Overview	.7					
	2.1 2.2 2.3 2.4	Waterbody Status Protected Areas Heavily Modified Waterbodies Artificial Waterbodies	.9 14					
3	Wa	terbody Risk	14					
	3.1 3.2 3.3 3.4 3.5	Overview of Risk	15 17 19					
4	Sig	nificant Issues in <i>At Risk</i> Waterbodies	19					
	4.1 4.2	All Waterbodies High Status Objective Waterbodies						
5	Sig	nificant pressures in <i>At Risk</i> Waterbodies	21					
	5.1 5.2	All Waterbodies High Status Objective Waterbodies						
6	Sou	rce Load Apportionment Modelling (SLAM)	26					
7	Loa	d Reduction Assessment	27					
	7.1 7.2	Nitrogen Load Reduction Phosphorous / Sediment Load Reduction						
8	2 nd	Cycle Areas for Action	28					
	8.1 8.2 8.3 8.4 8.5	Area for Action Overview2Status Change in 2 nd Cycle Areas for Action2Waterbody Risk in 2 nd Cycle Areas for Action2Significant Issues in 2 nd Cycle Areas for Action2Significant Pressure in 2 nd Cycle Areas for Action2	30 31 32					
9	3 rd	Cycle Recommended Areas for Action	33					
	9.1	Recommended Areas for Action Overview	33					
1() Cat	chment Summary	35					

List of Figures

Figure 1: Overview of subcatchments in the Bandon Ilen catchment	6
Figure 2: Waterbody types and numbers in the Bandon Ilen Catchment	7
Figure 3: Waterbody Status Breakdown (All waterbodies)	8
Figure 4: Status Class Changes between Cycle 2 and Cycle 3	9
Figure 5: Protected Areas – Public Health	11
Figure 6: Water Dependent SPAs / SACs and Salmonid Waters	13
Figure 7: Number of waterbodies in each risk category	15
Figure 8: Surface Water Risk Cycle 3	16
Figure 9: Surface Water Risk Change between Cycle 2 and Cycle 3	17
Figure 10: Cycle 3 Groundwater Body Risk	
Figure 11: Groundwater Body Risk Change between Cycle 2 & Cycle 3	19
Figure 12: Significant Issues across all At Risk WBs between Cycle 2 and Cycle 3	20
Figure 13: Significant Issues in At Risk High Status Objective Waterbodies	21
Figure 14: Significant Pressure (All At Risk Waterbodies)	22
Figure 15: Locations of Waterbodies where Agriculture is a Significant Pressure	25
Figure 16: Locations of Waterbodies where Urban Waste Water is a Significant Pressure	25
Figure 17: Locations of Waterbodies where Hydromorphology is a Significant Pressure	25
Figure 18: Locations of Waterbodies where Forestry is a Significant Pressure	25
Figure 19: Locations of Waterbodies where Urban Run-off is a Significant Pressure	25
Figure 20: Significant Pressure in At Risk High Status Objective Waterbodies	26
Figure 21: Estimated Proportions of N & P from Each Sector in the Bandon Ilen Catchment	27
Figure 22: Waterbodies where Agricultural Measures should be Targeted	28
Figure 23: 2 nd Cycle Areas for Action Locations	29
Figure 24: 2 nd Cycle Area for Action Waterbody Status Class Changes between Cycle 2 and Cycle 3.	31
Figure 25: Number of waterbodies in each risk category in 2 nd Cycle Areas for Action	32
Figure 26: Significant Issues across all 2 nd Cycle Areas for Action Waterbodies	32
Figure 27: Significant Pressures in 2 nd Cycle Area for Action Waterbodies	
Figure 28: 3 rd Cycle Recommended Areas for Action Locations	34

List of Tables

Table 1: Waterbody Status Breakdown Table (All Waterbodies)	8
Table 2: Designated shellfish areas in the catchment	10
Table 3: Natura 2000 Network Assessment Summary	12
Table 4: Nutrient sensitive areas in the catchment	14
Table 5: Waste Water Treatment Agglomerations identified as significant pressures in A	t Risk
waterbodies in Cycle 3	23
Table 6: 2 nd Cycle Areas for Action	29
Table 7: 3 rd Cycle Recommended Areas for Action Breakdown	34

1 Introduction

This report aims to provide an overview of the water quality status, risk, key issues and significant pressures for all waterbodies in the catchment based on the Characterisation Assessment undertaken for the 3^{rd} Cycle River Basin Management Plan. In addition, a comparative overview of the water quality in the Bandon Ilen catchment between Cycle 2 and Cycle 3 characterisation is provided along with a summary of the progress made in the 2^{nd} Cycle Areas for Action. The recommended list for the 3^{rd} Cycle Areas for Action is also provided.

To provide context, the Bandon Ilen catchment includes the area drained by the Rivers Bandon and Ilen and all streams entering tidal water between Templebreedy Battery and Mizen Head, Co. Cork, draining a total area of 1,803km² (Figure 1). he largest urban centre in the catchment is Bandon. The other main urban centres in this catchment are Kinsale, Clonakilty, Skibbereen and Dunmanway. The total population of the catchment is approximately 71,211 with a population density of 39 people per km².

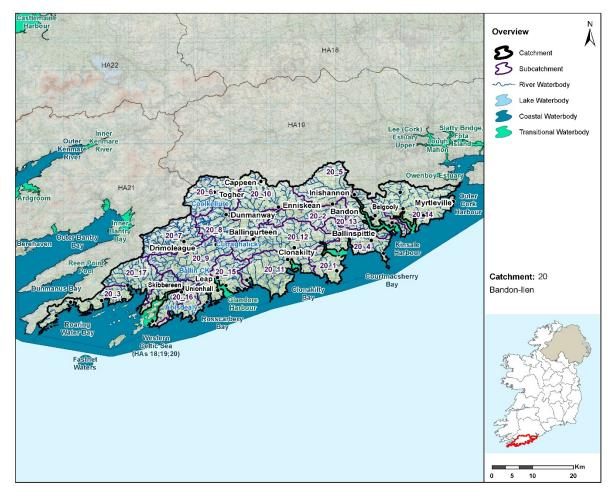


Figure 1: Overview of subcatchments in the Bandon Ilen catchment

The Bandon Ilen catchment is divided into 17 subcatchments (Figure 1) with 87 river waterbodies, six lakes, 11 transitional, 15 coastal waterbodies and nine groundwater bodies (Figure 2).

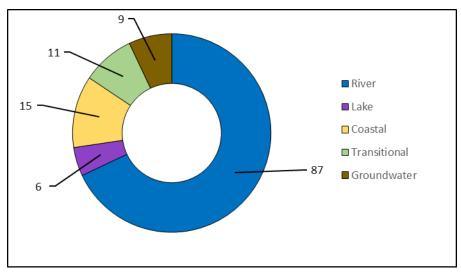


Figure 2: Waterbody types and numbers in the Bandon Ilen Catchment.

2 Waterbody Overview

2.1 Waterbody Status

- This assessment to inform the 3rd Cycle RBMP is largely based on WFD monitoring data for the period 2013-2018, which is the latest WFD monitoring assessment period for which all data are available.
- For this assessment to inform For Cycle 3, there are nine waterbodies achieving High Status, 51 achieving Good Status, 13 achieving Moderate Status, six Poor Status waterbodies and one Bad Status waterbody (Kilkeran Lake). There are 48 waterbodies in the catchment that do not have status assigned for Cycle 3. All waterbodies must achieve at least Good Ecological status.
- There are 15 river waterbodies that must achieve High Ecological Status (HES) in this catchment. These waterbodies are listed in Appendix 1. Of the 15 HES Environmental Objective waterbodies, seven river waterbodies are achieving High Status while six waterbodies are at Good Status, one waterbody (Bandon_030) is at Moderate Status and one waterbody (Diny_010) is at Poor Status.
- The overall number of waterbodies achieving High Status has increased from eight to nine between Cycle 2 and Cycle 3 (Figure 3 & Table 1). However, one river waterbody (Burncourt_020) declined from High Status to Good Status and two river waterbodies (Lingaun_010 & Aughnaglanny_010) declined from High Status to Moderate Status. There was an improvement from Moderate Status to High Status in two river waterbodies (Aherlow_040 & Clodiagh (Portlaw)_010) and an improvement from Good Status to High Status in the Aherlow_070.

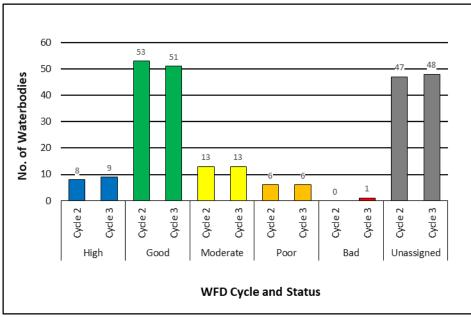


Figure 3: Waterbody Status Breakdown (All waterbodies)

2013-2018	River		Lake		Transitional		Coastal		Groundwater		Total	
Status	Cycle 2	Cycle 3	Cycle 2	Cycle 3	Cycle 2	Cycle 3	Cycle 2	Cycle 3	Cycle 2	Cycle 3	Cycle 2	Cycle 3
High	8	9	0	0	0	0	0	0	0	0	8	9
Good	41	35	1	2	0	0	3	5	8	9	53	51
Moderate	5	8	3	3	4	2	1	0	0	0	13	13
Poor	0	2	2	1	2	3	1	0	1	0	6	6
Bad	0	0	0	0	0	1	0	0	0	0	0	1
Un-assigned	33	33	0	0	5	5	9	10	0	0	47	48
Total	87	87	6	6	11	11	14	15	9	9	127	128

Table 1: Waterbody Status Breakdown Table (All Waterbodies)

- Figure 4 illustrates the change in status between Cycle 2 (assessment based largely on 2010-2015 WFD Monitoring data) and Cycle 3 (assessment largely based on 2013-2018 WFD monitoring data.
- Over this period nine (11%) waterbodies have improved in status, 60 (75%) waterbodies have remained unchanged and 11 (14%) waterbodies have declined in status.¹

¹ Unassigned waterbodies have not been considered in this Status class change assessment and therefore are not represented in Figure 5. Percentage displayed in Figure 4 are in relation to the total number of waterbodies with status assigned in both cycles, as opposed to total number of all waterbodies.

• There is an overall decline in the status of two waterbodies across the catchment since the Cycle 2 assessment.

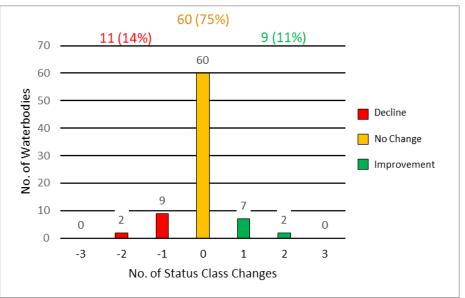


Figure 4: Status Class Changes between Cycle 2 and Cycle 3

2.2 Protected Areas

2.2.1 Drinking Water

- There are 15 surface waterbodies in the catchment identified as Drinking Water Protected Areas (DWPA) based on water abstraction data on the abstraction register and from other sources in 2018. All groundwater bodies nationally are identified as DWPA. DWPA layers can be viewed at https://gis.epa.ie/EPAMaps/Water-see Protected Areas-Drinking Water.
- All drinking waters in the catchment met the DWPA objective in 2019:
- For more detailed information please see the EPA reports on drinking water quality in 2019 for <u>Public Supplies</u>² and <u>Private Supplies</u>³.

2.2.2 Bathing Waters

- There are nine bathing waters in or directly adjacent to the catchment identified under the Bathing Water Regulations 2008.
- eight of the nine bathing waters had an Excellent classification for 2020, the remaining bathing water (Coolmaine) had a Good classification.
- For more detailed information please see the EPA report on <u>bathing water quality in 2020</u>⁴.

²<u>https://www.epa.ie/publications/compliance--enforcement/drinking-water/annual-drinking-water-reports/drinking-water-quality-in-public-supplies-2019.php</u>

³<u>https://www.epa.ie/publications/compliance--enforcement/drinking-water/annual-drinking-water-reports/focus-on-private-water-supplies-2019.php</u>

⁴<u>https://www.epa.ie/publications/monitoring--assessment/freshwater--marine/bathing-water-quality-in-ireland-2020-.php</u>

2.2.3 Shellfish Areas

- There are four designated shellfish area in the catchment.
- The Marine Institute assessed the average dissolved concentrations for metals in shellfish waters for the period 2016-2019 and the microbial quality in shellfish flesh for 2018. This assessment was used to determine if the WFD protected area objective for shellfish areas was met.
- Details on the shellfish area and its associated waterbody is summarised in Table 2.

Shellfish area		Water body inte	ersection	Objective met?	
Name	Code	Name	Code	Yes	No
Roaring Water Bay	IEPA2_0014	Roaring Water Bay	IE_SW_140_0 000	1	
Oyster Haven	IEPA2_0050	Oysterhaven	IE_SW_070_0 100	1	
Baltimore Harbour/Sherkin	IEPA2_0051	llen Estuary	IE_SW_130_0 100		~
		Roaring Water Bay	IE_SW_140_0 000		
Kinsale	IEPA2_0062	Lower Bandon Estuary	IE_SW_080_0 100		✓

Table 2: Designated shellfish areas in the catchment

The locations of Protected Areas associated with Public Health (Drinking Water, Bathing Water and Shellfish Areas, where applicable) are illustrated in Figure 5 below.

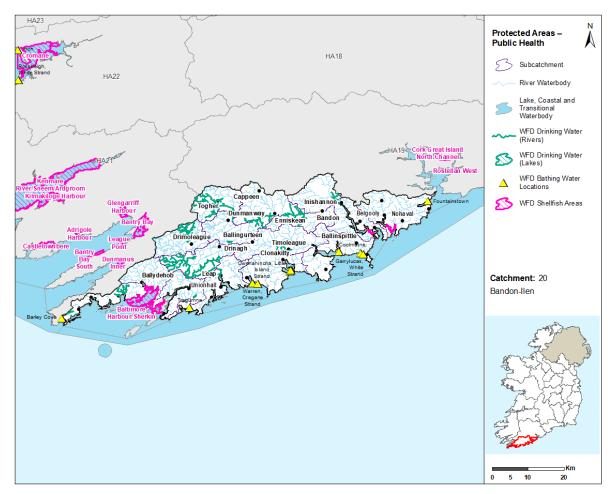


Figure 5: Protected Areas – Public Health

2.2.4 Natura 2000 Sites and Salmonid Waters

- Many of the habitats and species listed for protection in the Birds and Habitats Directives are water dependent. The Special Protection Areas (SPAs) and Special Areas of Conservation (SACs) with water dependent habitats or species in this catchment are presented in Figure 6, along with waterbodies designated as salmonid waters (S.I. No. 293 of 1988) and waterbodies with Fresh Water Pearl Mussel habitat, where identified.
- There are nine SACs in this catchment, all of which have water dependent habitats or species. The waterbodies within these SACs were assessed for associated water dependent habitats and species and if they met the supporting requirements for habitats and species using their 2013-2018 WFD status. For the purposes of the assessment, it was assumed that Good ecological status is adequate to meet the supporting conditions of all habitats and species with the exception of the Freshwater Pearl Mussel, which has additional requirements for supporting conditions set out in the Freshwater Pearl Mussel Regulations (S.I. No 296 of 2009) for macroinvertebrates, filamentous algae, phytobenthos, macrophytes and siltation.
- Specific water supporting conditions have not been identified for the dependent bird species in the SPAs and so waterbodies associated with SPAs are not included in this assessment.

Results of the overall assessment for this catchment are outlined in

Table 3 below, information at a waterbody level can be viewed at <u>Catchments.ie</u>.⁵

Table 3: Natura 2000 Network Assessment Summary

Water Body Type	Total No.	Meeting the Requirements	Did not meet the Requirements	Unknown*
Rivers	9	1	3	5
Transitional & Coastal	4	3	1	0

*As the waterbody status was unassigned.

- There are three river waterbodies with FWPM habitats, none of which had achieved the required macroinvertebrate standard as set out in the FWPM Regulations.
- There are no groundwater bodies delineated and assessed as Groundwater Dependent Terrestrial Ecosystems for this catchment.
- Water dependent SACs/ SPAs (including FWPM SAC sub-catchments) and salmonid waters in the catchment are illustrated in Figure 6.

⁵https://www.catchments.ie/download/catchments-assessments-protected-areas-supportingdocuments/

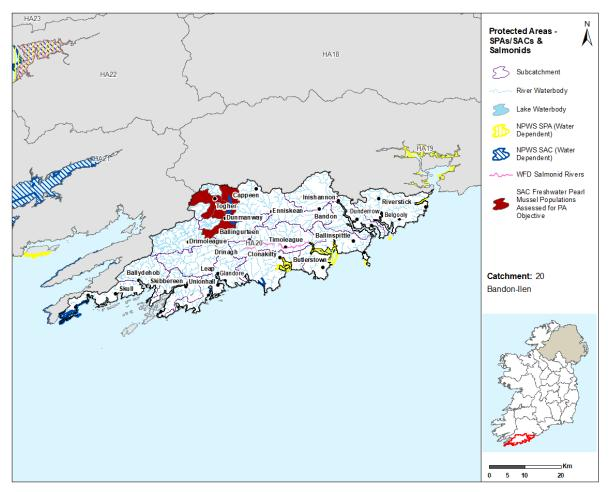


Figure 6: Water Dependent SPAs / SACs and Salmonid Waters

2.2.5 Nutrient Sensitive Areas

- The EPA carried out a review of Nutrient Sensitive Areas (NSAs) downstream of large urban waste water discharges in 2020. Once the regulations are in place, and nutrient sensitive areas have been identified, additional nutrient removal must be applied (if not already applied) to waste water treatment plants discharging to the sensitive area. If this treatment was in place the objective was deemed to have been met.
- There are two NSAs in the catchment and these are downstream of two urban wastewater agglomerations. The list of NSAs, associated agglomerations and intersecting water bodies are provided in Table 4.
- NSA objectives are being met in one of the two NSAs in the catchment.

Table 4: Nutrient sensitive areas in the catchment

	Agglomeration		Wate	Objectiv	Comment		
Nutrient Sensitive Area	Name	Code	Name	Code	Yes	No	Comment
			Lower Bandon Estuary	IE_SW_080_0100			Secondary
Bandon Estuary (upper and Lower)	Bandon	D0136-01	Upper Bandon Estuary	IE_SW_080_0300		~	Treatment in Place
Clonakility Harbour	Clonakilty	D0051-01	Clonakilty Harbour	IE SW 100 0100	√		Tertiary Treatment in place

2.3 Heavily Modified Waterbodies

 Based on the 1st and 2nd RBMPs there are currently no designated heavily modified water bodies (HMWB) in the Bandon Ilen catchment. There will be a consultation period on HMWBs for the 3rd Cycle RBMP and this will be completed for inclusion in the 3rd Cycle Final RBMP.

2.4 Artificial Waterbodies

• There are no Artificial Waterbodies (AWBs) present in the Bandon Ilen Catchment.

3 Waterbody Risk

3.1 Overview of Risk

- ♦ A waterbody that is *At Risk* means that either the waterbody is currently not achieving its Water Framework Directive (WFD) environmental objective of Good or High Ecological Status or that there is an upward trend in nutrients or ammonia and if this trend continues the waterbody Status will decline by the end of Cycle 3 and will fail to meet its environmental objective.
- A waterbody can be considered as *Review* for the following three reasons:
 - The waterbody does not have status assigned to it yet, it is referred to as an unassigned waterbody, and therefore there is not enough evidence to determine if it is *At Risk* or *Not At Risk*.
 - The waterbody has shown some slight evidence or improvement, but more evidence is needed before it can be considered as *Not At Risk.*
 - Measures are planned or have already been implemented for the waterbody and no further measures should be applied until there is enough time to assess if these measures are working.
- A waterbody is *Not At Risk* when it is achieving its environmental objective of either High or Good Status and that there is no evidence indicating that there is a trend towards status decline.
- In total there are 128 waterbodies in the Bandon-Ilen Catchment and 27 (21%) are At Risk, 34 (27%) in Review and 67 (52%) are Not At Risk.

3.2 Surface Waters

- For the 87 river waterbodies in the catchment, 13 (15%) are At Risk, 19 (22%) are in Review and 55 (63%) are Not At Risk.
- For the six lake waterbodies in the catchment, four (67%) are *At Risk* and two (33%) are *Not At Risk*. Abisdealy, Ballin CK, Coolkellure & Curraghalicky are the *At Risk* lake waterbodies in Cycle 3.
- For the 11 transitional waterbodies in the catchment, seven (64%) are *At Risk* and four (36%) are in *Review*.
- For the 15 coastal waterbodies in the catchment, two (13%) are *At Risk*, eight (53%) are in *Review* and five (33%) are *Not At Risk*. Clonakilty Bay & Rosscarbery Bay are the *At Risk* coastal waterbodies in the catchment.
- The largest proportion of *At Risk* waterbodies are found in rivers, accounting for 13 (48%) of 27 *At Risk* waterbodies. Figure 7 gives an overview of the breakdown of risk across waterbody types for both Cycle 2 and Cycle 3.
- Overall there is an increase by one in the number of *At Risk* waterbodies and a reduction of one in the number of *Not At Risk* waterbodies between Cycle 2 and Cycle 3. There is one additional waterbody (Lough Hyne coastal waterbody) in the catchment in Cycle 3 which explains the additional *Review* waterbody.

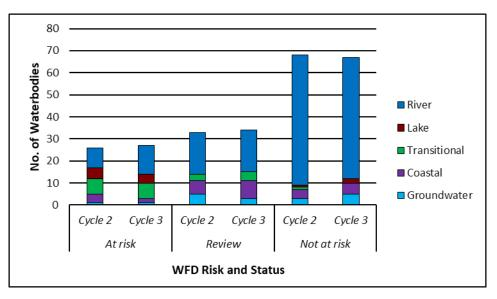


Figure 7: Number of waterbodies in each risk category

 The location of the At Risk, Review and Not At Risk surface waterbodies for Cycle 3 are shown in Figure 8 while the surface waterbodies that have experienced a change in risk between Cycle 2 and Cycle 3 are shown in Figure 9.

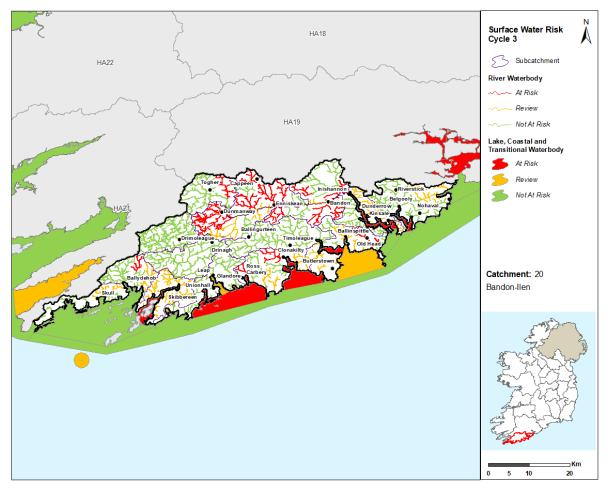


Figure 8: Surface Water Risk Cycle 3

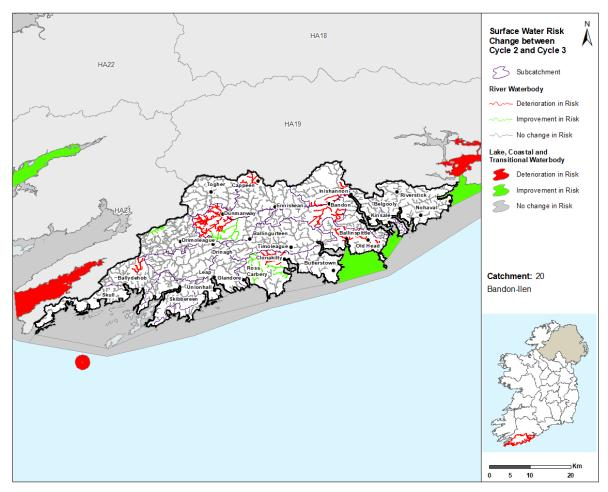


Figure 9: Surface Water Risk Change between Cycle 2 and Cycle 3

3.3 Groundwater

- For the nine groundwater bodies in the catchment, one (11%) is At Risk, three (33%) are in Review and five (56%) are Not At Risk. Ballinhassig East is the At Risk groundwater body in Cycle 3. However, it should be noted that the majority of the Ballinhassig East groundwater underlies the Lee Catchment (HA19) and only a negligible portion crosses the Bandon Ilen Catchment boundary in the north east of the catchment.
- In Cycle 2, there was one groundwater body (Waste Facility (W0089-02)) At Risk in this catchment, 16 in Review and 13 Not At Risk.
- The location of the At Risk, Review and Not At Risk groundwater bodies for Cycle 3 are shown in Figure 10 while the groundwater bodies that have experienced a change in risk between Cycle 2 and 3 are shown in Figure 11.

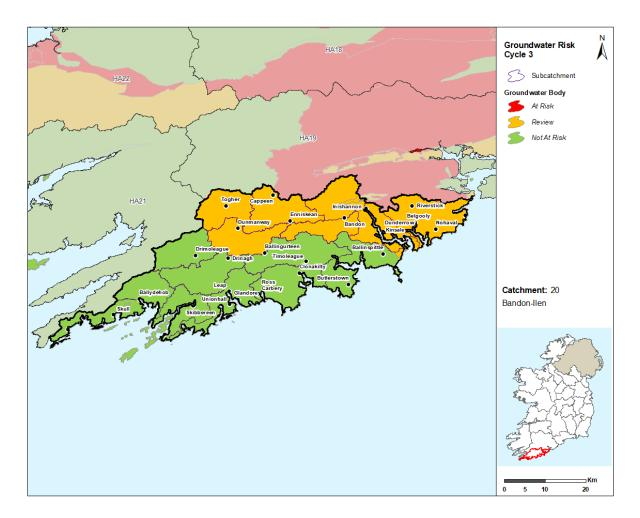


Figure 10: Cycle 3 Groundwater Body Risk

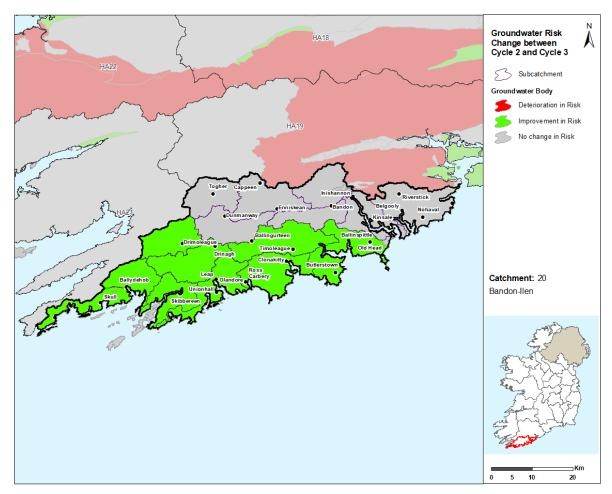


Figure 11: Groundwater Body Risk Change between Cycle 2 & Cycle 3

3.4 Heavily Modified Waterbodies

 There are no designated heavily modified water bodies (HMWB) in the Bandon Ilen catchment. There may be changes to HMWB designation once the Cycle 3 HMWB assessment has been completed and consulted on for the 3rd Cycle Final RBMP.

3.5 Artificial Waterbodies

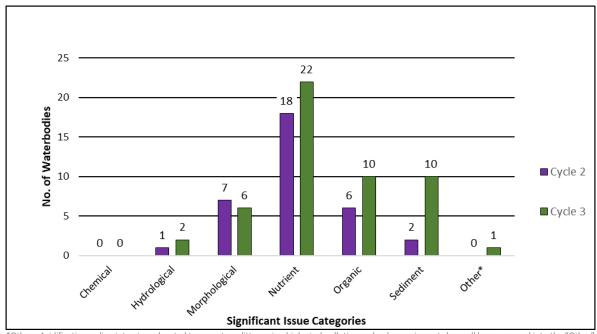
• There are no artificial waterbodies present in the Bandon-Ilen Catchment.

4 Significant Issues in *At Risk* Waterbodies

4.1 All Waterbodies

- Excess nutrients remain the most prevalent issue in the Bandon Ilen Catchment (Figure 12) impacting 22 waterbodies in Cycle 3. Organic pollution and sediment issues are each impacting 10 waterbodies, morphological and hydrological impacts are affecting six and two waterbodies, respectively.
 - For rivers, the main significant issues are nutrient pollution (10), sediment (9), morphological impacts (6), organic pollution (4) and hydrological impacts (1).

- For Lakes, the main significant issues are nutrient pollution (2), sediment (1) and hydrological impacts (1).
- For transitional waterbodies the significant issues are nutrient (7) and organic (5) pollution.
- Nutrient pollution is the issue in Rosscarberry Bay and Clonakilty Bay coastal waterbodies. Organic pollution is also an issue in Clonakilty Bay.
- The impact type in the *At Risk* groundwater body (Ballinhassig East) is unknown for Cycle 3.
- Between Cycle 2 and Cycle 3 the number of waterbodies with sediment issues have increased by eight, from two to 10. The number of waterbodies with nutrients issues have increased by four from 18 to 22. The number of waterbodies impacted by organic pollution has increased by four from six to 10. The number of waterbodies impacted by hydrological issues has increased by one from one to two.



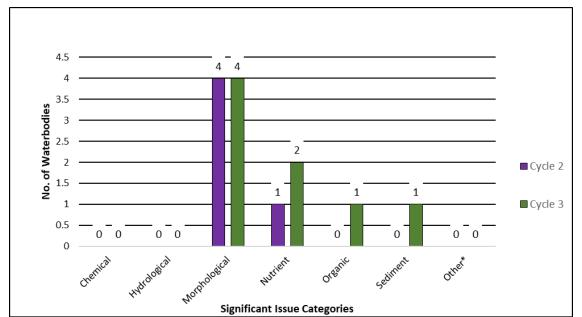
• The numbers of waterbodies with morphological issues have reduced from seven to six between Cycle 2 and Cycle 3.

*Other - Acidification, saline intrusion, elevated temperature, litter, microbiological pollution and unknown impacts have all been grouped into the "Other' issues category for the purpose of this report

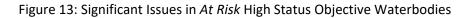
Figure 12: Significant Issues across all At Risk WBs between Cycle 2 and Cycle 3

4.2 High Status Objective Waterbodies

 In Cycle 3 for High Status Objective waterbodies morphological issues are impacting all four High Status Objective waterbodies (Leamawaddra_010, Caha_020, Blackwater (Bandon)_030 & Ballymahane_010) currently At Risk (Figure 13). Caha_020 is also impacted by sediment, nutrients and organic pollution. In addition to morphological issues, Blackwater (Bandon)_030 is impacted by nutrients.



*Other - Acidification, saline intrusion, elevated temperature, litter, microbiological pollution and unknown impacts have all been grouped into the "Other" issues category for the purpose of this report

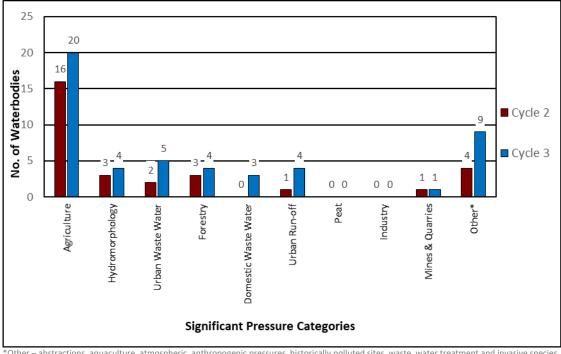


5 Significant pressures in At Risk Waterbodies

5.1 All Waterbodies

- Where waterbodies have been classed as *At Risk*, significant pressures have been identified.
- Figure 14 shows a breakdown of the number of *At Risk* waterbodies in each significant pressure category.
- The significant pressure affecting the greatest number of waterbodies is agriculture, followed by other⁶, urban waste water, forestry, hydromorphology, urban run-off, domestic waste water and mines & quarries.
- When comparing Cycle 2 and Cycle 3 the biggest change is an increase of four waterbodies where agriculture is a significant pressure, from 16 waterbodies in Cycle 2 to 20 waterbodies in Cycle 3. This suggests that agricultural pressures are the main reason for the overall decline in status of waterbodies since Cycle 2. However, all other significant pressure categories have experienced an increase with the expectation of mines & quarries which remained at one.

⁶ Abstractions, aquaculture, atmospheric, anthropogenic pressures, historically polluted sites, waste, water treatment and invasive species have all been grouped into the "Other" pressure category for the purpose of this report



*Other – abstractions, aquaculture, atmospheric, anthropogenic pressures, historically polluted sites, waste, water treatment and invasive species have all been grouped into the "Other" pressure category for the purpose of this report

Figure 14: Significant Pressure (All At Risk Waterbodies)

5.1.1 Pressure Type

5.1.1.1 Agriculture

Agriculture is a significant pressure in nine river waterbodies, one lake waterbody (Abisdealy), seven transitional waterbodies, two coastal waterbodies (Clonakilty Bay & Rosscarberry Bay) and Ballinhassig East groundwater body in Cycle 3. The issues related to farming in this catchment are generally related to loss of phosphorus and ammonia loss to surface waters from, for example, direct discharges; or runoff from yards, roadways or other compacted surfaces, or runoff from poorly draining soils on pastoral lands. Sediment can also be a problem from land drainage works, bank erosion from animal access or stream crossings.

5.1.1.2 Other significant pressures

• Invasive species

Invasive non-native (montbretia and non-native pine) plant species were identified during the 2018 as one of the significant pressures along the banks of the Leamawaddra_010 river waterbody. These invasive species are altering habitats and contributing to the less than High hydromorphological conditions and preventing the waterbody from achieving its High Status Objective.

• Other Anthropogenic Pressure – Windfarms

Siltation from construction activities associated with a windfarm was identified as the pressure leading to sediment issues in Caha_020.

• Unknown anthropogenic

The significant pressures impacting five river waterbodies (Bandon_060, Bandon_090, Bandon_100, Ballinspittle_010 & Clonakilty Stream_010), one lake waterbody (Curraghalicky) and one groundwater body (Ballinhassig East) are unknown.

5.1.1.3 Urban waste water

- Urban waste water agglomerations have been identified as a significant pressure in five At Risk river waterbodies (
- Table 5). Two out of the five agglomeration (Courtmacsherry and Timoleague and Bandon) identified as significant pressures, are scheduled to be upgraded in 2021.

Table 5: Waste Water Treatment Agglomerations identified as significant pressures in *At Risk* waterbodies in Cycle 3

Facility name	Facility Type	Waterbody	2013-18 Ecological Status	Irish Water's Expected CIP Completion Date ⁷
Courtmacsherry and Timoleague D0294	Agglomeration PE > 10,000	Argideen Estuary	Poor	2021
Skibbereen D0166	Combined Sewer Overflows	llen Estuary	Moderate	N/A
Dunmanway D0160	Combined Sewer Overflows	BANDON_030	Moderate	N/A
Bandon D0136	Combined Sewer Overflows	BANDON_090	Moderate	2021
Bandon D0136	Combined Sewer Overflows	BANDON_100	Moderate	2021

- Urban waste water significant pressures impacted three more waterbodies than in Cycle 2 (an increase from two to five waterbodies impacted). The following Agglomerations are pressures in Cycle 3 but were not significant pressures in Cycle 2.
 - o Dunmanway (D0160)
 - Bandon (D0135)

5.1.1.4 Forestry

Forestry is a significant pressure in three river waterbodies (Blackwater (Bandon)_010, Caha_020 & Diny_010) and one lake waterbody (Coolkellure) in Cycle 3. The issues are a range of forestry activities taking place particularly clearfelling and drainage, which have resulted in heavy siltation and altered habitats due to hydrological changes in surface water bodies. Nutrients issues in the Coolkellure lake water body have been attributed to forestry pressures.

5.1.1.5 Hydromorphology

Hydromorphology is a significant in three river waterbodies (Ballymahane_010, Caha_020 & Leamawaddra_010) and one lake waterbody (Ballin CK) in Cycle 3. Channelisation is impacting Ballymahane_010. Land drainage is impacting Caha_020. Overgrazing is impacting on Leamawaddra_010 river waterbody, altering habitat due to morphological changes and sediment issues. A weir present at the outlet of Ballin CK lake waterbody is restricting flows out of the lake and is deemed to be altering habitat due to hydrological changes.

5.1.1.6 Urban run-off

 Diffuse urban pressures, caused by misconnections, leaking sewers and runoff from paved and unpaved areas, have been identified as a significant pressure in three river waterbodies (Bandon_090, Bandon_100 & Clonakilty Stream_010) and one transitional waterbody (Ilen

⁷ Based on Irish Water's Capital Investment Programme (2020-2024) as of February 2021 and may be subject to change.

Estuary) impacted by bandon, Clonakilty and Skibbereen urban areas. Nutrient and organic pollution are the significant issues.

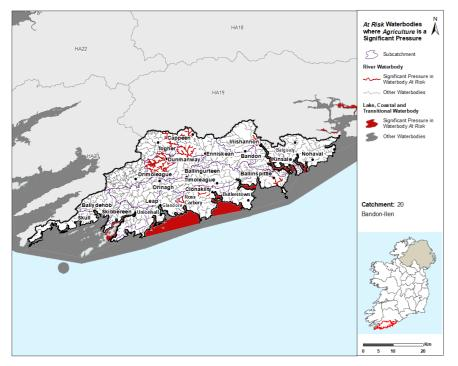
5.1.1.7 Domestic waste water

Domestic waste water has been identified as a significant pressure in two river waterbodies (Bandon_090, Bandon_100) and Ballinhassig East groundwater body. This is due to a concentration of domestic waste water treatment systems in close proximity to the water bodies. The significant issue is excess nutrients entering surface waters. Castlewoods DPI site was identified as the communal domestic waste water system deemed a significant pressure in the bandon_090 and contributing to nutrient and organic loads in the downstream Bandon_100.

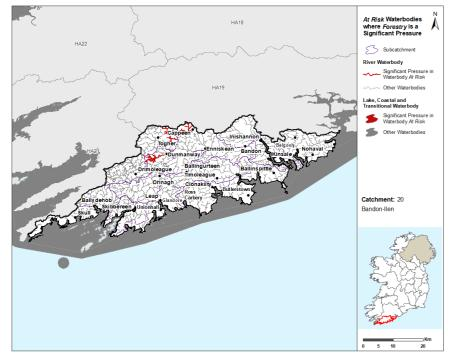
5.1.1.8 Mines & Quarries

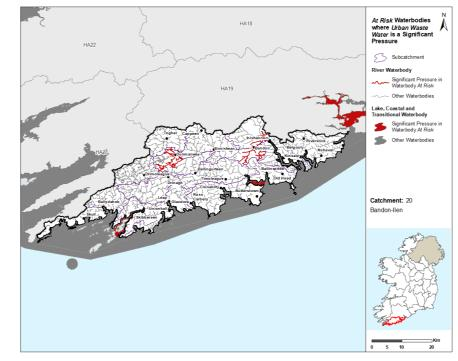
 Cork County Council reported that there are two quarries (unnamed) that do not have section 4 licences. The quarries are listed as significant pressures on the Caha_020 river waterbody with altered habitats due to morphological changes as the impact.

Figure 15 – Figure 19 illustrates the locations of waterbodies for the five most common pressures in order of prevalence (agriculture, urban waste water, hydromorphology, forestry and urban run-off) within the catchment in Cycle 3.



Pressure





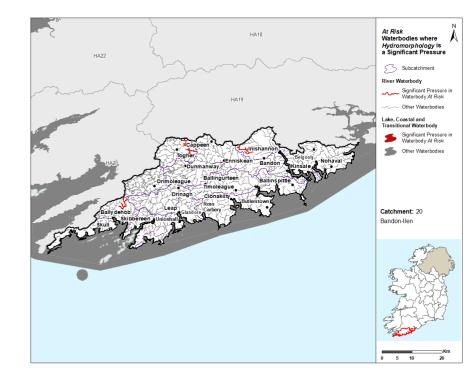
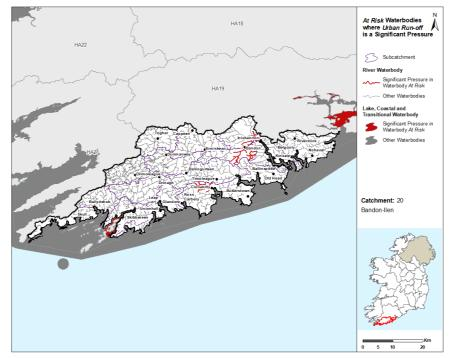
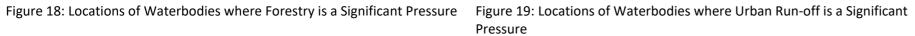


Figure 15: Locations of Waterbodies where Agriculture is a Significant Figure 16: Locations of Waterbodies where Urban Waste Water is a Figure 17: Locations of Waterbodies where Hydromorphology is a Significant Pressure

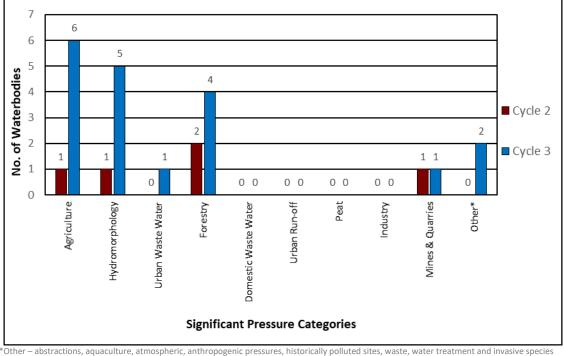


Significant Pressure



5.2 High Status Objective Waterbodies

 Hydromorphological pressures are the main significant pressure in High Status Objective waterbodies, identified in three out of the four *At Risk*, High Status Objective waterbodies. Agricultural pressures are impacting two waterbodies, forestry and mines & quarries are each impacting one waterbody.



*Other – abstractions, aquaculture, atmospheric, anthropogenic pressures, historically polluted sites, waste, water treatment and invasive speci have all been grouped into the "Other" pressure category for the purpose of this report Figure 20: Significant Pressure in At Risk High Status Objective Waterbodies

6 Source Load Apportionment Modelling (SLAM)

- The EPA has developed Source Load Apportionment Models (SLAM) for both P and N which estimate the proportion of the phosphorus and nitrogen inputs, respectively, to waters in each catchment that comes from each sector.
- The main data inputs for the model for agriculture are the 2018 land parcel (LPIS) and animal (AIMs) data from the Department of Agriculture Food and the Marine. The Urban Waste Water (UWW) data comes from Irish Water's discharge monitoring data. The model also calculates the inputs from a range of other sectors, including for example, forestry, septic tanks, peat, urban runoff and atmospheric deposition.
- In the catchment pasture and arable land is responsible for 90% and 7% of the nitrogen load respectively while land in pasture contributes 26% and discharges from urban waste water, IPPC discharges and other Licenced discharges each contribute 19% of the phosphorus loadings for the catchment (Figure 17).

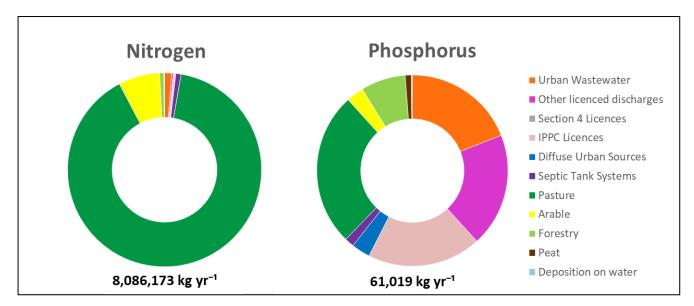


Figure 21: Estimated Proportions of N & P from Each Sector in the Bandon Ilen Catchment

7 Load Reduction Assessment

7.1 Nitrogen Load Reduction

- An assessment was undertaken to determine if nitrogen reductions in rivers, streams and lakes are required for Transitional and Coastal (TRACs) waterbodies to achieve their WFD environmental objective. The outcome of the assessment indicated that 10 of the 46 catchments require N reductions in our inland waters to restore some TRAC waterbodies. The assessment report can be found at <u>https://www.catchments.ie/assessment-of-the-catchments-that-need-reductions-in-</u> nitrogen-concentrations-to-achieve-water-quality-objectives.
- The N reduction required in the Bandon Ilen Catchment is considered to be high and ranges from 500-2000 t N/yr.
- Source load apportionment modelling indicates that the main sources of N in the catchment are 90% pasture, 7% arable, 1% Urban waste water and 2% from miscellaneous sources.

7.2 Phosphorous / Sediment Load Reduction

• Further modelling work is required to determine if and what P load reductions are required.

Figure 22 highlights areas where agricultural measures for nitrogen, sediment and phosphorus should be targeted. Waterbodies with orange fill are areas where nitrogen measures should be targeted, waterbodies with blue fill are areas where sediment or phosphorus should be targeted and waterbodies with orange and blue hatching highlight areas where multiple measures (phosphorus /sediment and nitrogen) are required. Pollution Impact Potential mapping for both phosphorus and nitrogen in the catchment are provided in Appendix 2.

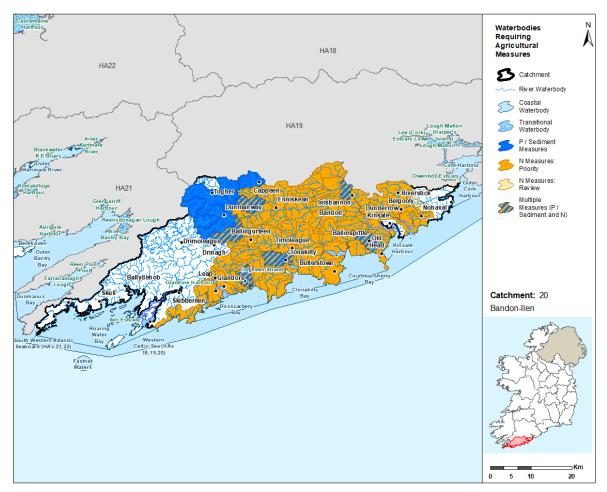


Figure 22: Waterbodies where Agricultural Measures should be Targeted

8 2nd Cycle Areas for Action

8.1 Area for Action Overview

There were five Areas for Action, comprising of 16 waterbodies, selected for further characterisation and action in the catchment for the 2nd Cycle River Basin Management Plan. The Areas for Action in the catchment are listed in Table 6 and shown in Figure 23. LAWPRO, in conjunction with local authorities and stakeholders from the South-western Regional Operational Committee, have been working in these areas since 2018.

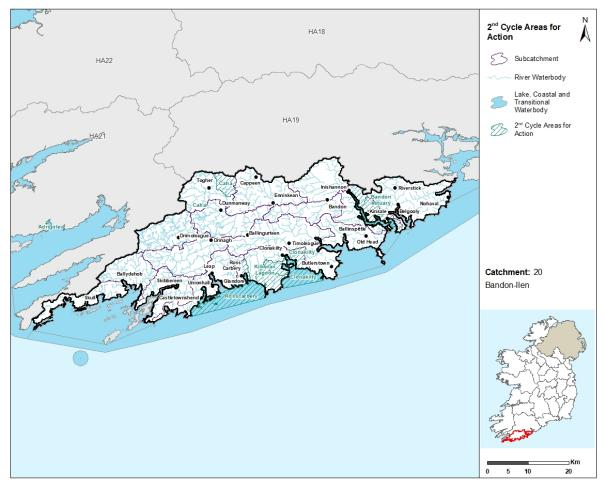


Figure 23: 2nd Cycle Areas for Action Locations

2 nd Cycle Area	Number of	Sub-	Local	Reason for Selection
for Action	Waterbodies	catchment	Authority	
	2	20.11	Carl	• Failing to meet protected area objectives for a Natura habitat (1150 coastal lagoon).
Kilkeran Lagoon	2	20_11	Cork	 Active community group linked to heritage issues Manageable area High amenity area.
Clonakilty	4	20_11	Cork	 Potential estuary project Building on proposed improvements for WWTP. Small catchment discharging into estuary. Headwaters flowing into Clonakilty harbour. The coastal waterbody is failing to meet protected area objectives for bathing water. One deteriorated waterbody.
Bandon estuary	5	20_13	Cork	 Potential estuary project. Lower Bandon estuary is failing to meet protected area objectives for Shellfish (Kinsale). Building on proposed improvements at Bandon and Innishannon WWTP. Headwater streams to Bandon estuary.
Caha	2	20_6	Cork	• Failing to meet protected area objectives for Freshwater Pearl Mussel (19 of 27 catchments of

Table 6: 2 nd	Cycle Areas	for Action
--------------------------	-------------	------------

2 nd Cycle Area	Number of	Sub-	Local	Reason for Selection
for Action	Waterbodies	catchment	Authority	
				S.I. 296 2009).
				 Bandon rivers trust in the area.
				 Deteriorated HES objective waterbody.
				 Rosscarbery harbour is unassigned but algal
				blooms have increased in size and frequency.
Deccerbery		20 11	Card	 Building on proposed improvements at
Rosscarbery	3	20_11	Cork	Cortmascherry and Timoleague WWTP
			 Headwater streams flowing directly into 	
				Rosscarbery Harbour and Bay.

8.2 Status Change in 2nd Cycle Areas for Action

- For Cycle 3, of the 16 waterbodies in the 2nd Cycle Areas for Action, there are three waterbodies at Good Status (Caha_020, Carhoo_010 & Clonakilty Bay), three waterbodies at Moderate Status (Tinneel Stream_010, Coolkellure lake waterbody & Lower Bandon Estuary), two waterbodies at Poor Status (Clonakilty Harbour coastal waterbody & Upper Bandon Estuary), one waterbody at Bad Status (Kilkeran Lake) and seven waterbodies where status has not been assigned.
- There is an overall decline in the status of one 2nd cycle Areas for Action waterbody (two improvements and three declines) across the catchment.⁸
- Of the nine waterbodies within the 2nd Cycle Areas for Action which had status assigned, four experienced no change in status between Cycle 2 and Cycle 3, two waterbodies (Carhoo_010 & Clonakilty Bay) experienced an improvement and three waterbodies (Upper Bandon Estuary, Clonakilty Harbour & Kilkeran Lake) were subject to deterioration in status (Figure 24). The two waterbody improvements were in the Clonakilty Area for Action. The waterbodies which experienced decline were in Bandon estuary, Clonakilty and Kilkeran Lagoon Areas for Action.

⁸ Status class change cannot be calculated for waterbodies where status has not been assigned in either cycle 2 or 3 and therefore these waterbodies are not represented in Figure 18. Percentage displayed in the chart below are in relation to the total number of waterbodies with status assigned in both cycles, as opposed to total number of all waterbodies.

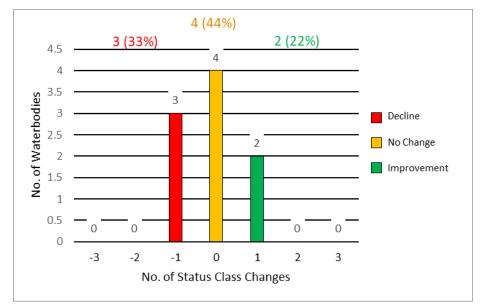


Figure 24: 2nd Cycle Area for Action Waterbody Status Class Changes between Cycle 2 and Cycle 3

8.3 Waterbody Risk in 2nd Cycle Areas for Action

- For the 16 waterbodies in the 2nd Cycle Areas for Action, nine (56%) of these are At Risk, six (38%) in Review and one (6%) is Not At Risk.
- Of the eight river waterbodies in 2nd Cycle Areas for Action, two (25%) are At Risk, five (63%) are in Review and one (13%) is Not At Risk. Caha_020 and Tinneel Stream_010 are the At Risk river waterbodies.
- The only lake waterbody (Coolkellure) in a Cycle 2 Area for Action is *At Risk*.
- Of the five transitional waterbodies in 2nd Cycle Areas for Action, four (80%) are At Risk and one (20%) is in Review. Lower Bandon Estuary, Upper Bandon Estuary, Clonakilty Harbour & Rosscarbery Harbour are the At Risk transitional waterbodies.
- Both of the coastal waterbodies (Clonakilty Bay & Rosscarbery) Bay in 2nd Cycle Areas for Action are *At Risk*.
- Figure 25 gives an overview of the breakdown of risk across waterbody types for both Cycle 2 and Cycle 3 in 2nd Cycle Areas for Action.
- Overall there is a decrease from 10 to nine At Risk waterbodies in 2nd Cycle Areas for Action between Cycle 2 and Cycle 3. Carhoo_010 river waterbody improved to Not At Risk.

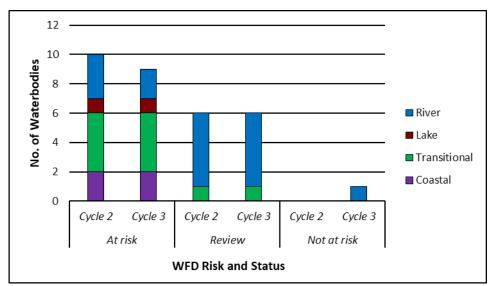
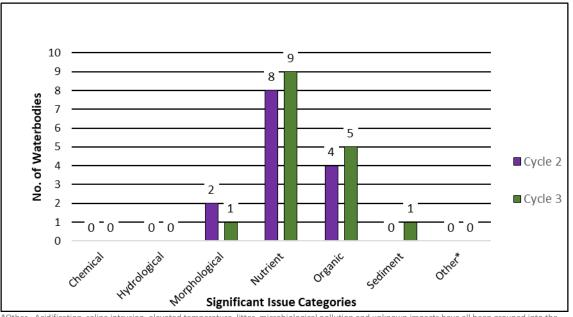


Figure 25: Number of waterbodies in each risk category in 2nd Cycle Areas for Action

8.4 Significant Issues in 2nd Cycle Areas for Action

- Based on the EPA assessment for Cycle 3, the significant issue in the 2nd Cycle Areas for Action is nutrient pollution, impacting nine waterbodies (Figure 26). This is followed by organic pollution which is impacting five waterbodies, sediment impacting one waterbody (Caha_020) and morphological impacts, impacting one waterbody (Caha_020).
- The number of 2nd Cycle Areas for Action waterbodies associated with morphological significant issues have reduced by one, from two to one between Cycle 2 and Cycle 3. The number of waterbodies impacted by nutrient pollution, organic pollution and sediment issues have each increased by one since Cycle 2.

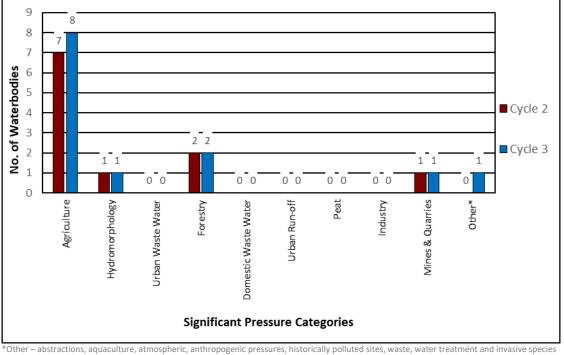


*Other - Acidification, saline intrusion, elevated temperature, litter, microbiological pollution and unknown impacts have all been grouped into the "Other" issues category for the purpose of this report

Figure 26: Significant Issues across all 2nd Cycle Areas for Action Waterbodies

8.5 Significant Pressure in 2nd Cycle Areas for Action

- For Cycle 3, in 2nd Cycle Areas for Action waterbodies in the catchment the dominant significant pressures are:
 - Agriculture eight waterbodies are impacted in Cycle 3, an increase of from seven waterbodies in Cycle 2.
 - Forestry two waterbodies (Caha_020 & Coolkellure) remain impacted in Cycle 3.
 - Hydromorphology one waterbody (Caha_020) remains impacted in Cycle 3.
 - Mines & quarries one waterbody (Caha_020) remains impacted in Cycle 3.
 - Other In Caha_020 there is also an unknown additional pressure contributing to the sediment load which was not identified in Cycle 2.
- When comparing the significant pressures in the 2nd Cycle Areas for Action between Cycle 2 and 3 there has been there has been no change in the number of waterbodies affected by each significant pressure category in the catchment with the exception of agriculture and unknown anthropogenic pressure type which each increase by one waterbody.



"Other – abstractions, aquaculture, atmospheric, anthropogenic pressures, historically polluted sites, waste, water treatment and invasive spec have all been grouped into the "Other" pressure category for the purpose of this report

Figure 27: Significant Pressures in 2nd Cycle Area for Action Waterbodies

9 3rd Cycle Recommended Areas for Action

9.1 Recommended Areas for Action Overview

For the 3rd Cycle Draft River Basin Management Plan Areas for Action have been extended out to not only include Prioritised Areas for Action undertaken by LAWPRO which focussed on restoring waterbodies, but to also include restoration work undertaken by all agencies under Areas for Restoration. In addition, protection work is included under Areas for Protection and research, pilot schemes and community initiatives are included under Catchment Projects. The aim of the 3rd Cycle Plan is to capture all activity that is working to restore, improve and/or protect waterbodies. There are 14 Recommended Areas for Action, comprising of 39 waterbodies, selected for further characterisation and action in the catchment for the 3rd Cycle River Basin Management Plan. 21 of the 39 waterbodies in the 3rd Cycle Recommended Areas for Action are *At Risk*, nine are in *Review* and nine are *Not At Risk*. The 14 Recommended Areas for Action consist of one Area for Protection, 12 Areas for Restoration and one Catchment Project. LAWPRO are the proposed lead organisation in five Recommended Areas for Action, Cork County Council are the proposed lead in Recommended Areas for Action and IFI are the proposed lead in the remaining Recommended Area for Action (IIen). The Recommended Areas for Action in the catchment are listed in Table 7 and shown in Figure 28. The reason for selecting each waterbody in a Recommended Area for Action is provided in Appendix 3.

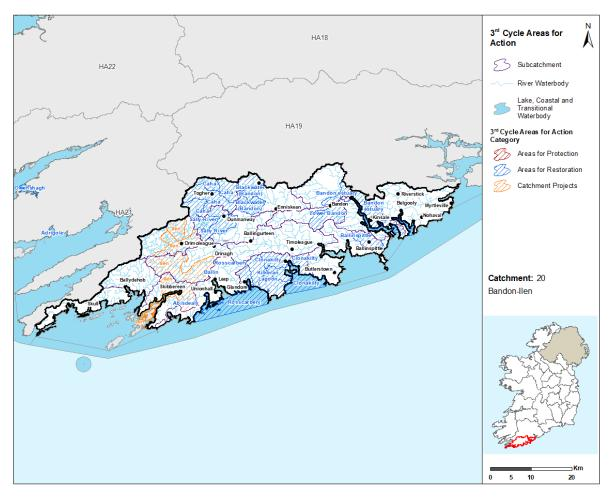


Figure 28: 3rd Cycle Recommended Areas for Action Locations

Table 7: 3 rd Cycle Recommended	Areas for Action Breakdown
--	----------------------------

3rd Cycle Recommended Areas for Action	Number of Waterbodies	Recommended Areas for Action Category	Recommended Areas for Action Sub-category	Lead Organisation
			Prioritised Areas for	
Caha	5	Restoration	Action LAWPRO	LAWPRO
			LA Areas for Restoration	
Sally River	2	Restoration	Local Authorities	Cork County Council
			LA Areas for Restoration	
Lower Bandon	2	Restoration	Local Authorities	Cork County Council

3rd Cycle		Recommended Areas for					
Recommended Areas for Action	Number of Waterbodies	Action Category	Recommended Areas for Action Sub-category	Lead Organisation			
Blackwater			LA Areas for Restoration				
(Bandon)	3	Restoration	Local Authorities Cork County Council				
			LA Areas for Restoration				
Ballinspittle	1	Restoration	Local Authorities	Cork County Council			
			Prioritised Areas for				
Clonakilty	5	Restoration	Action LAWPRO	LAWPRO			
			Prioritised Areas for				
Bandon estuary	5	Restoration	Action LAWPRO	LAWPRO			
			Prioritised Areas for				
Kilkeran Lagoon	2	Restoration	Action LAWPRO	LAWPRO			
		Catchment					
llen	5	Projects	Public Body Research	IFI			
			Prioritised Areas for				
Rosscarbery	4	Restoration	Action LAWPRO	LAWPRO			
			LA Areas for Restoration				
Abisdealy	1	Restoration	Local Authorities	Cork County Council			
			LA Areas for Restoration				
Ballin	1	Restoration	Local Authorities	Cork County Council			
			LA Areas for Restoration				
Oysterhaven	2	Restoration	Local Authorities	Cork County Council			
			LA Areas for Protection				
Lissagriffin Lake	1	Protection	Local Authorities	Cork County Council			

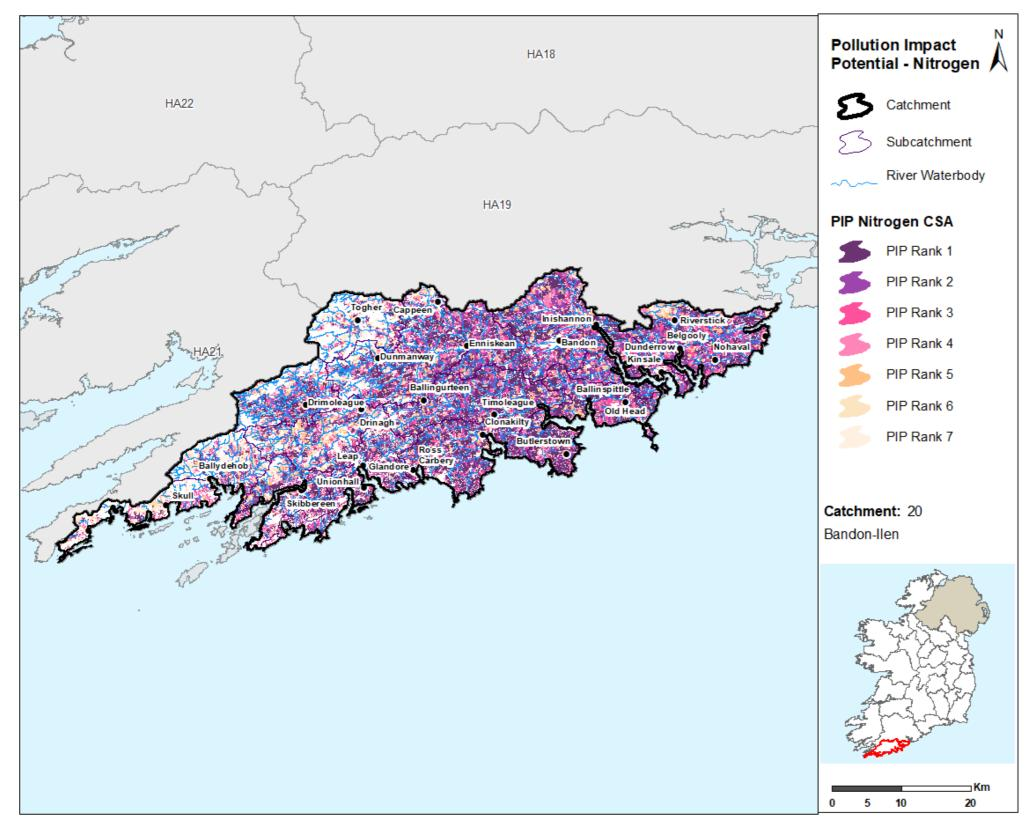
10 Catchment Summary

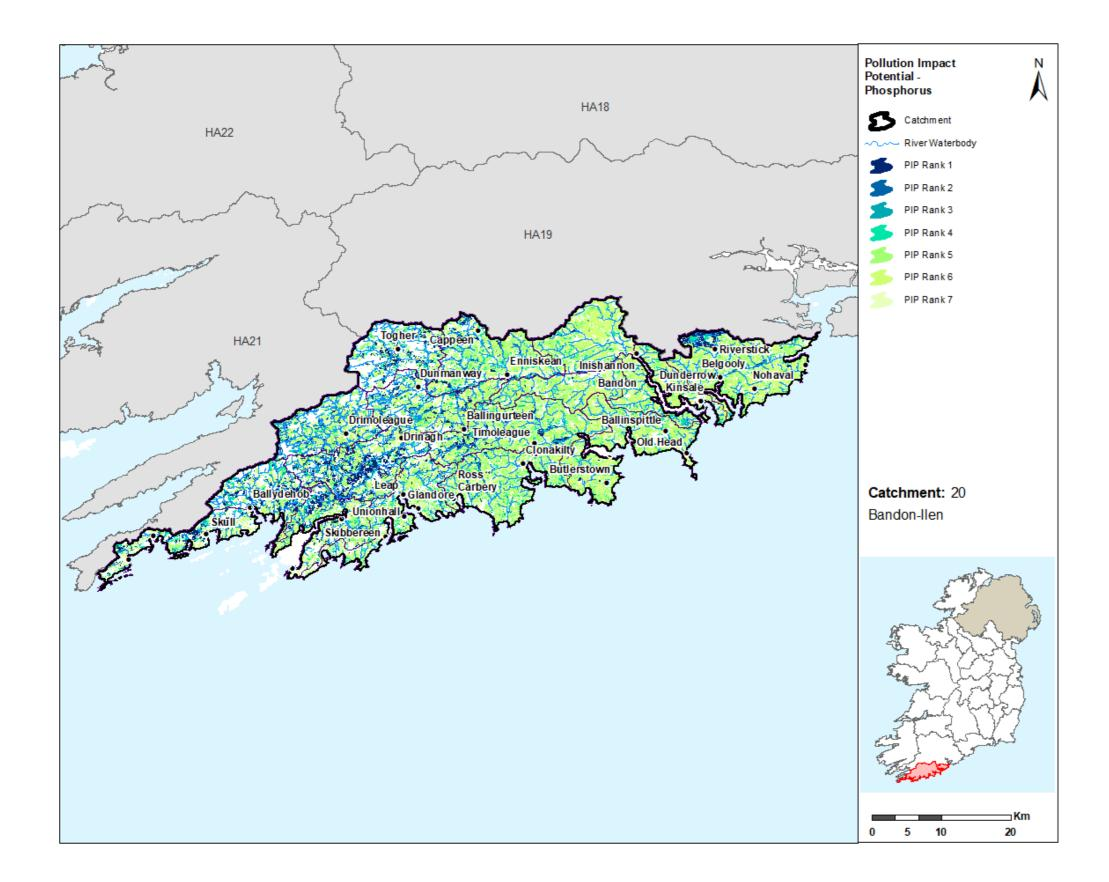
- Of the 87 river waterbodies, 13 are *At Risk* of not meeting their WFD objectives.
- Four out of six lake waterbodies are *At Risk* of not meeting their WFD objectives.
- Seven out of 11 transitional waterbodies in the catchment are *At Risk* and are impacted by eutrophication. Agriculture is the significant pressure.
- Two out of 15 coastal waterbodies are *At Risk* of not meeting their WFD objectives.
- One out of nine groundwater bodies is At Risk.
- There has been a slight deterioration across the catchment with 27 waterbodies *At Risk* in Cycle 3 compared to 26 waterbodies *At Risk* in Cycle 2.
- The main significant issues are impacts from nutrient pollution, followed by sediment, organic pollution and morphological impacts.
- The main significant pressures are agricultural pressures followed by urban waste water, forestry and hydromorphological pressures and urban run-off.
- Between Cycle 2 and Cycle 3 there was an increase in the number of waterbodies in all significant pressure categories with the exception of mines & quarries which remains the same.
- In the 2nd Cycle Areas for Action, 10 waterbodies were At Risk in Cycle 2 and nine waterbodies are At Risk in Cycle 3. Carhoo_010 changed from At Risk to Not at Risk. Hydromorphology (channelization) was a significant pressure in Cycle 2 but is no longer a significant pressure in Cycle 3.
- There are 14 3rd Cycle Recommended Areas for Action for Cycle 3. They comprise of 39 waterbodies with 21 waterbodies *At Risk*, nine in *Review* and nine *Not At Risk*.

Appendix 1 High ecological status objective waterbodies

Waterbody Name	Waterbody Type	Waterbody Code	Status 2013-2018
BALLYMAHANE_010	River	IE_SW_20B010700	Good
BLACKWATER (BANDON)_030	River	IE_SW_20B040800	Good
BRINNY_020	River	IE_SW_20B070100	High
САНА_010	River	IE_SW_20C010400	High
САНА_020	River	IE_SW_20C010700	Good
GLASHAGLORAGH (CORK)_010	River	IE_SW_20G020400	High
ILEN_030	River	IE_SW_20I010300	High
LEAMAWADDRA_010	River	IE_SW_20L010200	Good
LEAMAWADDRA_020	River	IE_SW_20L010400	High
OWENNASHINGAUN_010	River	IE_SW_200020200	High
OWENNASHINGAUN_020	River	IE_SW_200020700	High

Appendix 2 Pollution Impact Potential Mapping





Appendix 3 Summary information on all waterbodies in the Bandon Ilen Catchment

Subcatchment Code	Waterbody Code	Waterbody Name	Waterbody Type	Risk 10-15	Risk 13-18	Status 10-15	Status 13-18	High Ecological Status Objective Waterbody	Significant Pressures	Recommended Areas for Action Name	Recommended Areas for Action (reasons for selection)
20_12	IE_SW_20A020045	ARGIDEEN_010	River	Not at risk	Not at risk	Good	Good	No			
20_12	IE_SW_20A020060	ARGIDEEN_020	River	Not at risk	Not at risk	Good	Good	No			
20_12	IE_SW_20A020100	ARGIDEEN_030	River	Not at risk	Not at risk	Good	Good	No			
20_12	IE_SW_20A020200	ARGIDEEN_040	River	Not at risk	Not at risk	Good	Good	No			
20_4	IE_SW_20A300900	ARTITEIGE_010	River	Review	Review	Unassigned	Unassigned	No			
20_3	IE_SW_20A360930	ARDUSLOUGH_010	River	Not at risk	Not at risk	Unassigned	Unassigned	No			
20_15	IE_SW_20A430910	Ardgehane_010	River	Not at risk	Not at risk	Unassigned	Unassigned	No			
20_5	IE_SW_20B010700	BALLYMAHANE_010	River	At risk	At risk	Good	Good	Yes	Hymo		
20_5	IE_SW_20B011000	BALLYMAHANE_020	River	Not at risk	Not at risk	Good	Good	No			
20_6	IE_SW_20B020050	BANDON_010	River	Not at risk	Not at risk	Good	Good	No		Caha	Expand PAA under SC approach for 20_6
20_6	IE_SW_20B020200	BANDON_020	River	Not at risk	Not at risk	Good	Good	No		Caha	Connects waterbodies identified for restoration/protection. Expand PAA
20, 10, 20, 8	IE SW/ 208020200	BANDON 030	River	Not at risk	Atrick	Good	Moderate	No	Δ.σ. 1104/04/	Sally Piyor	At Risk waterbody failing to meet its WFD objective. Multiple pressures including urban, forestry, agriculture and hydromorphology (areas of land reclamation/improvement are evident in catchment). Also wind farm and sand/gravel pit. Builds on existing work of CCC
20_10, 20_8	IE_SW_20B020300			Not at risk	At risk			No	Ag, UWW	Sally River	Builds on existing work of CCC.
20_10, 20_8	IE_SW_20B020400	BANDON_040	River	Not at risk	Not at risk	Good	Good	No			
20_10, 20_8	IE_SW_20B020550	BANDON_050	River	Review	Review	Good	Good	No			
20_10, 20_2	IE_SW_20B020600	BANDON_060	River	At risk	At risk	Moderate	Moderate	No	Other		
20_10, 20_2	IE_SW_20B020700	BANDON_070	River	Not at risk	Not at risk	Good	Good	No			
20_2, 20_5	IE_SW_20B020780	BANDON_080	River	Not at risk	Review	Unassigned	Unassigned	No	DWW, Other, UR,		Review status waterbody which is failing to meet its WFD objective. Level 1 abstraction catchment. Builds on existing work of CCC. Potential pressures from Bandon WWTP, & AIBP Bandon discharge, Major flood relief
20_2, 20_5 20_13, 20_5	IE_SW_20B020800	BANDON_090 BANDON 100	River	Review	At risk At risk	Good	Moderate	No	UWW Ag, DWW, Other, UR, UWW	Lower Bandon	works, Intensive dairy & tillage catchment. Review status waterbody which is failing to meet its WFD objective. Builds on existing work of CCC. Multiple pressures including licensed discharges and major flood relief works. Intensive agriculture in the Brinny catchment. Secondary pressure also suspected.

Subcatchment Code	Waterbody Code	Waterbody Name	Waterbody Type	Risk 10-15	Risk 13-18	Status 10-15	Status 13-18	High Ecological Status Objective Waterbody	Significant Pressures	Recommended Areas for Action Name	Recommended Areas for Action (reasons for selection)
20_17	IE_SW_20B030200	BAWNAKNOCKANE_010	River	Not at risk	Not at risk	Good	Good	No			
		BLACKWATER								Blackwater	Proposed by Cork Co Co as lead. Builds on
20_10	IE_SW_20B040300	(BANDON)_010	River	Not at risk	At risk	Good	Moderate	No	Ag, For	(Bandon)	their existing work programme
		BLACKWATER								Blackwater	Proposed by Cork Co Co as lead. Builds on
20_10	IE_SW_20B040600	(BANDON)_020	River	Not at risk	Not at risk	Good	Good	No		(Bandon)	their existing work programme
		BLACKWATER								Blackwater	Proposed by Cork Co Co as lead. Builds on
20_10	IE SW 20B040800	(BANDON)_030	River	At risk	At risk	Good	Good	Yes	Ag	(Bandon)	their existing work programme
20_5	IE SW 20B070070	BRINNY 010	River	Not at risk	Not at risk	Good	Good	No	0		
20_5	IE SW 20B070100	BRINNY 020	River	Not at risk	Not at risk	High	High	Yes			
20_8	IE SW 20B080800	BEALANASCARTANE 010	River	At risk	Review	Moderate	Moderate	No			
20_4	IE_SW_20B090100	BALLINSPITTLE_010	River	Review	At risk	Good	Moderate	No	Ag, Other	Ballinspittle	Review status waterbody, failing to meet WFD objectives Blue flag identified bathing waters downstream is in an SPA with the lower catchment in a proposed natural heritage area. Multiple pressures including agriculture (intensive dairy & tillage), COA, construction works in recent years in village and small area of coillte forestry in catchment. Nutrient and sediment issues noted by EPA biologist. May be a rainfall driven catchment so pathways need to be broken or NMP's required.
		BALLINSPITTLE_010 BURRANE 010	River			Good		No	Ag, Other	Ballinspittle	required.
20_12	IE_SW_20B100200	-		Not at risk	Not at risk		Good				
20_1	IE_SW_20B940880	BARRERAGH_010	River	Review	Review	Unassigned	Unassigned	No		-	HSO waterbody.
20_6	IE_SW_20C010400	CAHA 010	River	Not at risk	Not at risk	High	High	Yes		Caha	Expand PAA to include headwaters
20_6	IE_SW_20C010400	CAHA_020	River	At risk	At risk	Good	Good	Yes	Ag, For, Hymo, M+Q, Other	Caha	Existing PAA and Proof of Concept waterbody. ASSAP work programme won't be complete
20_15	IE_SW_20C020810	CASHEL (CORK)_010	River	Not at risk	Not at risk	Good	Good	No			
20_7	IE_SW_20C030400	CLODAGH_010	River	Not at risk	Not at risk	Good	Good	No			
20_11	IE_SW_20C050300	CLONAKILTY STREAM_010	River	Not at risk	At risk	Good	Poor	No	Ag, Other, UR	Clonakilty	Expand PAA to include inputting waterbodies Clonakilty Stream deteriorated in last monitoring period Existing PAA waterbody. ASSAP work may
20_11	IE_SW_20C060300	CARHOO_010	River	At risk	Not at risk	Moderate	Good	No		Clonakilty	not be complete
20_15	IE SW 20C120530	CARRIGLUSKY 010	River	Not at risk	Not at risk	Unassigned	Unassigned	No		· ·	

Subcatchment Code	Waterbody Code	Waterbody Name	Waterbody Type	Risk 10-15	Risk 13-18	Status 10-15	Status 13-18	High Ecological Status Objective Waterbody	Significant Pressures	Recommended Areas for Action Name	Recommended Areas for Action (reasons for selection)
20_8	IE SW 20D010050	DINY 010	River	Not at risk	At risk	Good	Poor	No	Ag, For	Sally River	Failing to meet its WFD objective. Upstream waterbody to Bandon 30, also at risk. Red dot site. Builds on existing work of CCC. Multiple pressures include forestry, Agricultre and urban. Evidence of ongoing land reclamation/improvement in the catchment.
20_8	1L_3W_20D010030			NOUALTISK	ALTISK	GOOG	FUUI	NO	Ag, 101		Existing PAA waterbody. FC not yet
20_13	IE_SW_20D600820	DERRYNAGASHA_010	River	Review	Review	Unassigned	Unassigned	No		Bandon estuary	commenced so ASSAP work programme wont be complete
20_14	IE_SW_20D710620	DOONAVANIG_010	River	Not at risk	Not at risk	Unassigned	Unassigned	No			
20_13	IE_SW_20D730990	DROMDOUGH_010	River	Not at risk	Not at risk	Unassigned	Unassigned	No			
20_3	IE_SW_20D770630	DERREENNATRA_010	River	Not at risk	Not at risk	Unassigned	Unassigned	No			
20_1	IE_SW_20E050970	East Cruary_010	River	Review	Review	Unassigned	Unassigned	No			
20_3	IE_SW_20E070850	SKULL_010	River	Review	Review	Unassigned	Unassigned	No			
20_4	IE_SW_20F310780	Flaxfort Strand_010	River	Not at risk	Not at risk	Unassigned	Unassigned	No			
20_14	IE_SW_20F330850	Farranamoy_010	River	Not at risk	Not at risk	Unassigned	Unassigned	No		-	
20_12	IE_SW_20G020400	GLASHAGLORAGH (CORK)_010	River	Not at risk	Not at risk	High	High	Yes			
20_11	IE_SW_20H070690	Hayes' Cross Roads_010	River	Review	Review	Unassigned	Unassigned	No		Kilkeran Lagoon	Existing PAA waterbody. FC not yet commenced so ASSAP work programme wont be complete
20_7	IE_SW_201010100	ILEN_010	River	Not at risk	Not at risk	Good	Good	No		Ilen	IFI have included the Ilen catchment in their climate change research project
											IFI have included the Ilen catchment in their
20_7	IE_SW_20I010160	ILEN_020	River	Not at risk	Not at risk	Good	High	No		llen	climate change research project IFI have included the Ilen catchment in their
20_9	IE_SW_20I010300	ILEN_030	River	Not at risk	Not at risk	High	High	Yes		llen	climate change research project
20_16	IE_SW_20I010350	 ILEN 040	River	Review	Review	Unassigned	Unassigned	No		llen	IFI have included the Ilen catchment in their climate change research project
20_4	IE_SW_20K010100	KILBRITTAIN_010	River	Not at risk	Not at risk	Good	Good	No			
20_4	IE_SW_20K010300	KILBRITTAIN_020	River	Not at risk	Review	Good	Good	No			
20_17	IE_SW_20K050700	KNOCKROE_010	River	Not at risk	Not at risk	Unassigned	Unassigned	No			
20_13	IE_SW_20K190980	KNOCKNABOHILLY 010	River	Review	Review	Unassigned	Unassigned	No		Bandon estuary	Existing PAA waterbody. FC not yet commenced so ASSAP work programme wont be complete
20_13	IE SW 20K800990	KILLANAMAUL 010	River	Not at risk	Not at risk	Unassigned	Unassigned	No			
20_15	IE_SW_20K950970	KILLANGAL_010	River	Not at risk	Not at risk	Unassigned	Unassigned	No			
20_13	IE_SW_20K980910	KNOCKNACURRA_010	River	Not at risk	Not at risk	Unassigned	Unassigned	No			
20_17	IE SW 20L010200	LEAMAWADDRA 010	River	Not at risk	At risk	High	Good	Yes	Hymo, Other		
20_17	IE SW 20L010400	LEAMAWADDRA 020	River	Not at risk	Not at risk	High	High	Yes			

Subcatchment Code	Waterbody Code	Waterbody Name	Waterbody Type	Risk 10-15	Risk 13-18	Status 10-15	Status 13-18	High Ecological Status Objective Waterbody	Significant Pressures	Recor Areas Action
20_15	IE_SW_20L040100	LEAP STREAM_010	River	Not at risk	Not at risk	Good	Good	No		
20_16	IE_SW_20L450850	LETTERSHAW_010	River	Review	Review	Unassigned	Unassigned	No		
20_13	IE_SW_20L510960	LAHERFINEEN_010	River	Review	Review	Unassigned	Unassigned	No		Bando
20_3	IE_SW_20L560540	LOWERTOWN_010	River	Not at risk	Not at risk	Unassigned	Unassigned	No		
20_14	IE_SW_20M010100	MINANE_020	River	Not at risk	Not at risk	Good	Good	No		
20_14	IE_SW_20M010200	Minane (Cork)_010	River	Review	Review	Unassigned	Unassigned	No		
20_16	IE_SW_20M580810	MALLAVONEA_010	River	Review	Review	Unassigned	Unassigned	No		
20_14	IE_SW_20N050960	Newborough_010	River	Not at risk	Not at risk	Unassigned	Unassigned	No		
20_11	IE_SW_20N100620	North Ring Curraghgrane_010	River	Review	Review	Unassigned	Unassigned	No		Clona
20_12	IE_SW_200010200	OWENKEAGH_010	River	Not at risk	Not at risk	Good	Good	No		
20_12	IE_SW_200010600	OWENKEAGH_020	River	Not at risk	Not at risk	Good	Good	No		
20_7	IE_SW_200020200	OWENNASHINGAUN_010	River	At risk	Not at risk	Good	High	Yes		
20_7	IE_SW_200020700	OWENNASHINGAUN_020	River	Not at risk	Not at risk	High	High	Yes		
20_11	IE_SW_200030400	OWNAHINCHY_010	River	At risk	Not at risk	Moderate	Good	No		Rossci
20_3	IE_SW_200060910	Oughter Callaros_010	River	Not at risk	Not at risk	Unassigned	Unassigned	No		
20_17	IE_SW_20R010400	RATHRUANE_010	River	Not at risk	Not at risk	High	High	No		
20_15	IE_SW_20R020800	ROURY_010	River	Not at risk	Not at risk	Good	Good	No		
20_15	IE_SW_20R021000	ROURY_020	River	Not at risk	Not at risk	Good	Good	No		
20_17	IE_SW_20R030900	Roaring Water River_010	River	Review	Review	Unassigned	Unassigned	No		
20_9	IE_SW_20S010400	SAIVNOSE_010	River	Not at risk	Not at risk	Good	Good	No		
20_9	IE_SW_20S010900	SAIVNOSE_020	River	Not at risk	Not at risk	Good	Good	No		
20_5	IE_SW_20S020500	SALL_010	River	Not at risk	Not at risk	Good	Good	No		
20_14	IE_SW_20S030800	STICK_010	River	Not at risk	Not at risk	Good	Good	No		
20_3	IE_SW_20S360700	SHANAVAGH_010	River	Review	Review	Unassigned	Unassigned	No		
20_11	IE_SW_20T020050	TINNEEL STREAM_010	River	At risk	At risk	Moderate	Moderate	No	Ag	Rossc
20_3	IE_SW_20T030990	TOORMORE_010	River	Not at risk	Not at risk	Unassigned	Unassigned	No		
20_4	IE_SW_20W050990	WHITE STRAND_010	River	Not at risk	Not at risk	Unassigned	Unassigned	No		
20_3	IE_SW_20_133	Tooreen	Lake	Not at risk	Not at risk	Good	Good	No		
20_16	IE_SW_20_148	Abisdealy	Lake	At risk	At risk	Poor	Moderate	No	Ag	Abisde

S
y
AA on
,
y
nt

Subcatchment Code	Waterbody Code	Waterbody Name	Waterbody Type	Risk 10-15	Risk 13-18	Status 10-15	Status 13-18	High Ecological Status Objective Waterbody	Significant Pressures	Reco Area Actic
20_15	IE_SW_20_150	Ballin CK	Lake	At risk	At risk	Poor	Poor	No	Нуто	Ballir
20_6	IE_SW_20_153	Coolkellure	Lake	At risk	At risk	Moderate	Moderate	No	For	Caha
20_8	IE_SW_20_158	Curraghalicky	Lake	At risk	At risk	Moderate	Moderate	No	Other	Cana
20 3	IE_SW_20_53	Skeagh	Lake	At risk	Not at risk	Moderate	Good	No		
17_5, 19_12, 20_1, 20_11, 20_13, 20_14, 20_15, 20_3,		Western Celtic Sea (HAs								
20_4	IE_SW_010_0000 IE_SW_010_0100	18;19;20)	Coastal Coastal	Not at risk	Not at risk Review	Unassigned	Unassigned	No No		
19_12, 19_15,	IE_3W_010_0100	Lough Hyne	COdStal		Review	0	Unassigned	NO		
20 14	IE SW 050 0000	Outer Cork Harbour	Coastal	Review	Not at risk	Good	Good	No		
20_13, 20_4	IE_SW_080_0000	Kinsale Harbour	Coastal	At risk	Not at risk	Good	Good	No		
20_13	IE_SW_080_0200	Kinsale Marsh, Commoge	Coastal	Review	Review	Unassigned	Unassigned	No		
20_1, 20_4	IE_SW_090_0000	Courtmacsherry Bay	Coastal	At risk	Review	Poor	Good	No		
20_1, 20_11	IE_SW_100_0000	Clonakilty Bay	Coastal	At risk	At risk	Moderate	Good	No	Ag	Clona
20_11	IE_SW_100_0200	Inchydoney	Coastal	Review	Review	Unassigned	Unassigned	No		
20_11	IE_SW_100_0300	White's Marsh	Coastal	Review	Review	Unassigned	Unassigned	No		
20_11	IE_SW_100_0400	Clogheen Strand	Coastal	Review	Review	Unassigned	Unassigned	No		
20_11, 20_15	IE_SW_110_0000	Rosscarbery Bay	Coastal	At risk	At risk	Unassigned	Unassigned	No	Ag	Rosso
20_16	IE_SW_120_0000	Fastnet Waters	Coastal	Not at risk	Review	Unassigned	Unassigned	No		
20_15, 20_16,	IE SW/ 140 0000	Poaring Water Pay	Coastal	Not at rick	Not at rick	Good	Good	No		
20_17, 20_3	IE_SW_140_0000	Roaring Water Bay Ballyrisode Bridge	Coastal	Not at risk	Not at risk	Good	Good	No		
20_3	IE_SW_140_0100	Lagoon	Coastal	Review	Review	Unassigned	Unassigned	No		
20_3, 21_1, 21_11, 21_2, 21_3, 21_9, 22_10, 22_11,		South Western Atlantic								
22_19, 23_11	IE_SW_150_0000	Seaboard (HAs 21;22)	Coastal	Not at risk	Not at risk	Unassigned	Unassigned	No		
20_14	IE_SW_070_0100	Oysterhaven	Transitional	At risk	At risk	Unassigned	Unassigned	No	Ag	Oyste
	IE_SW_070_0200	Oysterhaven Lake, Clashroe	Transitional	Review	Review	Unassigned	Unassigned	No		Oyste

ommended	Decommended Areas for Action (reasons
as for ion Name	Recommended Areas for Action (reasons for selection)
ion Name	significant land improvement/reclamation
	works & drainage. Direct hydrological
	connection to lake. This may have caused
	sediment loss to lake, & also possibly
	nutrients due to potential loss of applied
	fertilisers when reseeding lands.
	Proposed by Cork Co Co as lead. Builds on
in	their existing work programme
	Existing PAA waterbody. ASSAP work may
а	not be complete
	·
	Existing PAA waterbody. Further
nakilty	characterisation won't be complete
	Existing PAA waterbody. Further
scarbery	characterisation won't be complete
•	
	Proposed by Cork Co Co as lead. Builds on
terhaven	their existing work programme
	Proposed by Cork Co Co as lead. Builds on
terhaven	their existing work programme

Subcatchment Code	Waterbody Code	Waterbody Name	Waterbody Type	Risk 10-15	Risk 13-18	Status 10-15	Status 13-18	High Ecological Status Objective Waterbody	Significant Pressures	Recommended Areas for Action Name	Recommended Areas for Action (reasons for selection)
20_13	IE_SW_080_0100	Lower Bandon Estuary	Transitional	At risk	At risk	Moderate	Moderate	No	Ag	Bandon estuary	Existing PAA waterbody. Further characterisation won't be complete
20_13		Lower Buildon Estudiy		/ te fisik	/ terisic		Moderate		o' 'o		Existing PAA waterbody. Further
20_13, 20_5	IE_SW_080_0300	Upper Bandon Estuary	Transitional	At risk	At risk	Moderate	Poor	No	Ag	Bandon estuary	characterisation won't be complete
20_1, 20_12,		Ausidaan Estuanu	Tana siti sa sl	A to a start to	A to whether	Deer	Deer	Na			
20_4	IE_SW_090_0200	Argideen Estuary	Transitional	At risk	At risk	Poor	Poor	No	Ag, UWW		Existing PAA waterbody. Further
20_11	IE_SW_100_0100	Clonakilty Harbour	Transitional	At risk	At risk	Moderate	Poor	No	Ag	Clonakilty	characterisation won't be complete
											Existing PAA waterbody. FC not yet
20.44			T	D. I.		David		N			commenced so ASSAP work programme
20_11	IE_SW_110_0100	Kilkeran Lake	Transitional	Review	Review	Poor	Bad	No		Kilkeran Lagoon	wont be complete Existing PAA waterbody. FC still ongoing so
20_11	IE_SW_110_0200	Rosscarbery Harbour	Transitional	At risk	At risk	Unassigned	Unassigned	No	Ag	Rosscarbery	ASSAP work won't be complete
20_15	IE_SW_110_0300	Glandore Harbour	Transitional	Review	Review	Unassigned	Unassigned	No			
20_16	IE_SW_130_0100	llen Estuary	Transitional	At risk	At risk	Moderate	Moderate	No	Ag, UR, UWW	llen	IFI have included the Ilen catchment in their climate change research project Also proposed by BIM: Shellfish Designated Area; Oyster; Regular incident reports of WWTP breaches
20 2 24 44			Tana siti sa sl	Not of state	Deview	I la secience d	Line set and a			Line wiffin Labo	Proposed by Cork Co Co as lead. Builds on
20_3, 21_11 18_11, 18_19, 18_23, 18_25, 18_7, 18_8, 19_1, 19_10, 19_11, 19_13, 19_14, 19_15, 19_16, 19_17, 19_18, 19_2, 19_3, 19_5, 19_6, 19_7, 19_8, 19_9, 20_10, 20_13, 20_14, 20_5 18_4, 18_7, 18_9,	IE_SW_G_004	Lissagriffin Lake Ballinhassig East	Groundwater	Not at risk Review	Review At risk	Good	Good	No	Ag, DWW, Other	Lissagriffin Lake	their existing work programme
19_10, 19_14, 19_18, 19_3, 19_4, 19_6, 19_7, 19_9, 20_10, 20_6, 21_19, 21_7, 22_8 20_16 20_3		Ballinhassig West Bandon Islands Waste Facility (W0089- 02)	Groundwater Groundwater Groundwater	Not at risk Not at risk At risk	Not at risk Not at risk Not at risk	Good Good Poor	Good Good Good	No No			

r	Review	Review	Good	Goo	
M+Q: Mines and Quarries					
Pea	t: Peat Drainage ar	nd Extraction			
UR: Urban Run-off					
UWW: Urban Waste Water					
t of an Investigative Assessment.					

Review

Review

Waterbody Type Risk 10-15 Risk 13-18 Status 10-15 Status 13-18

Not at risk Not at risk

Review

Review

Review

Good

Good

Good

Not at risk Good

Groundwater

Groundwater

Groundwater

Groundwater

Groundwater

For: Forestry

Hymo: Hydromorphology

DWW: Domestic Waste Water

Subcatchment

19 10, 19 14, 20_17, 20_3, 20_6, 20_7, 21_1, 21_10, 21_11, 21_12, 21_13, 21_14, 21_15, 21_16, 21_17, 21_18, 21_19, 21_2, 21_20, 21_3, 21_4, 21_5, 21_6, 21_7, 21_8, 21_9, 22_10, 22_11, 22_13, 22_14, 22_6, 22_7, 22_8

20_1, 20_11, 20_12, 20_13, 20_15, 20_16, 20_17, 20_2, 20_3, 20_4, 20_6, 20_7, 20_8, 20_9, 21 11, 21 20

19_14, 19_15, 19_9, 20_10, 20_12, 20_13, 20_14, 20_2, 20_4, 20_5, 20_6, 20_7, 20_8, 20_9, 21_19, 21_20

19_15, 20_5

19_15, 20_5

Ag: Agriculture

Waterbody Code

IE SW G 019

IE SW G 085

IE_SW_G_086

IE_SW_G_087

IE_SW_G_088

Waterbody Name

Beara Sneem

Bandon

Skibbereen-Clonakilty

Code

Ind: Industry

Note: Significant Pressures for Review water bodies have not been included as they will need to be confirmed as part

Brinny Gravels East

Brinny Gravels West

45

High Ecological Status

No

No

No

No

No

Good

Good

Good

Good

Objective

Waterbody

Significant

Pressures

Recommended Areas for Action Name	Recommended Areas for Action (reasons for selection)