NS 2 FRESHWATER PEARL MUSSEL SUB-BASIN MANAGEMENT PLANS

REPORT ON MORPHOLOGICAL MONITORING AND CATCHMENT WALKOVER RISK ASSESSMENTS IN THE AUGHAVAUD CATCHMENT

September 2009

TABLE OF CONTENTS

APPE	NDIX 3	CATCHMENT WALKOVER RISK ASSESSMEN	NT SHEET
APPE	NDIX 2	FIELD SURVEY PHOTOGRAPHS	
APPE	NDIX 1	RHAT FIELD SHEET	
3.0	RESULTS		7
1.1 1.2		dromorphology Asessment Technique (RHAT) nt Walkover Risk assessment	
2.0	METHODO	DLOGY	4
1 II	NTRODUCT	TION	3

INTRODUCTION

In order to assess the hydromorphological alterations within the Aughavaud catchment the EPA WFD classification tool called the River Hydromorphology Assessment Technique (RHAT) was utilised by RPS. This tool was developed through the North South Share project, to classify rivers in terms of their morphology. It is a field technique which assigns a channel typology. This influences the rivers physical attributes assessed in the field. The technique assigns a morphological classification directly related to that of the WFD – high, good, moderate, poor and bad.

RHAT surveys were carried out at high risk areas located within pearl mussel populations. The methodology classifies river hydromorphology based on a departure from naturalness, and assigns a morphological classification, based on semi-quantitative criteria. It is designed to be a rapid visual assessment based on information from desktop studies, using GIS data, aerial photography, historical data and data obtained from previous field surveys as well as observations in the field.

A catchment walkover risk assessment survey sheet was also designed by the project team in conjunction with NPWS in order to focus the collation of the pressure data in the field with respect to the Freshwater Pearl Mussel. The risk sheet was divided into eight categories designed to highlight the main pressures within the catchment. The eight categories are as follows:

- Source of erosion
- Diffuse Nutrient
- Diffuse Silt
- Current Riparian Zone
- Field Drainage
- Outfalls
- Abstractions
- Barriers to Migration

Each sub-pressure within the eight categories is analysed and an overall risk assessment of High, Medium or Low is assigned to that category. The "one out all out principle" is then used to assign the river stretch or point an overall risk category. A detailed description, together with a series of photographs outlining the pressures is also taken. The risk assessment sheets will assist the project team in focussing the specific freshwater pearl mussel measures within the catchment.

Location of survey stretches and points are shown in Figure 1

2.0 METHODOLOGY

Sampling was carried out on the 22nd of April 2009.

2.1 RIVER HYDROMORPHOLOGY ASSESSMENT TECHNIQUE (RHAT)

Classification of hydromorphology can be used to contribute to the status classification of water bodies at high ecological status only. However, RHAT plays a vital role in identifying why a water body might be failing to achieve Good Ecological Status as it is based on the observed impact in the field. It can assist in deciding what indirect and direct efforts are needed to improve status and in helping to prevent further deterioration.

The eight criteria that are scored are:

- 1. Channel morphology and flow types
- 2. Channel vegetation
- 3. Substrate diversity and embeddedness
- 4. Channel flow status
- 5. Bank and bank top stability
- 6. Bank and bank top vegetation
- 7. Riparian land use
- 8. Floodplain connectivity

Sheet 1 of the RHAT form contains the Field Health and Safety sheet which is filled on arrival at the site. Before the field survey, a desk study is required this element of the survey was completed as part of the development of the draft sub-basin management plans. The reach identification and physical characterisation sections for each field site are recorded on Sheet 2 (see Appendix 1) with all information available from GIS and aerial photographs, including:

- a. expected stream type and the description of various stream types
- b. catchment and reach-scale pressures (these may help to identify, confirm or explain field observations);
- c. expected riparian vegetation types (for high quality status);
- d. the weather conditions on the day of the survey, and those immediately preceding the day of the survey. This information is important to interpret the effects of storm events on the survey results;
- e. the estimated stream width and the reach length to be assessed (~ 40 x width).
- f. any other notable issues (e.g. from previous surveys).

A score is allocated to each relevant attribute (the number of attributes to be assessed will depend on the stream type). Where the condition departs from the reference condition, note should be made if this condition results from a particular identifiable pressure. Where possible and where relevant, all attributes should be included in the assessment, using the assessment sheet (Sheet 3, see Appendix 1). If an attribute is not assessed, the score-summary table should be amended (cells shaded) and a note made as to why the assessment was not carried out. The WFD status can still be calculated on the basis of other attributes, but with a note that a particular attribute was omitted.

Transfer scores for individual attributes to the summary table on the survey Sheet 2. Finally the overall WFD category can be calculated using the following values:

> 0.8	= high
0.6 - 0.8	= good
0.4 - 0.6	= moderate
0.2 - 0.4	= poor
< 0.2	= bad

For the purposes of the assessment as part of the NS2 project, a high status for morphology is desirable for pearl mussel habitats. Through work carried out by the Shannon IRBD project on the Freshwater Morphology Programme of Measures Study, it was found that an observed relationship exists between biological data and a RHAT score. The study confirmed that morphological pressure can impact biology and therefore ecological status. In general, sites with RHAT scores less than 0.6 also have less than good Q scores. Similarly high levels of siltation affecting macrophyte populations are reflected by less than good RHAT scores.

Grid references were recorded at all sites using a GPS together with site photographs which were taken using a digital camera.

2.2 CATCHMENT WALKOVER RISK ASSESSMENT

During the development of the draft sub-basin management plans throughout 2008 a complete desk study was conducted of all relevant biological, water quality and pressure source data within the Aughavaud catchment. Best use was made of all available datasets such as the pressure source data collated by the River Basin District Projects for the Article V Characterisation and Programme of Measures Studies. This work Aughavauded the NS 2 project team to assess the catchment through the combined availability of aerial imagery and digitised pressure information. Where gaps in this data existed together with areas that required ground truthing such as physical barriers to migration, catchment walkover risk assessments were focussed throughout the 2009 field survey season.

The catchment walkover risk assessment sheet (See Appendix 3) covers eight main categories or pressures which are subsequently sub-divided into the various sources. Each source is ticked if present and an overall risk assessment for each pressure assigned from High to Medium to Low over the survey length or point. All eight pressures are combined to give an overall risk assessment to the catchment based on the "one out all out principle".

3.0 RESULTS

Figure 1 indicates where the Aughavaud RHAT assessments were carried out throughout the catchment.

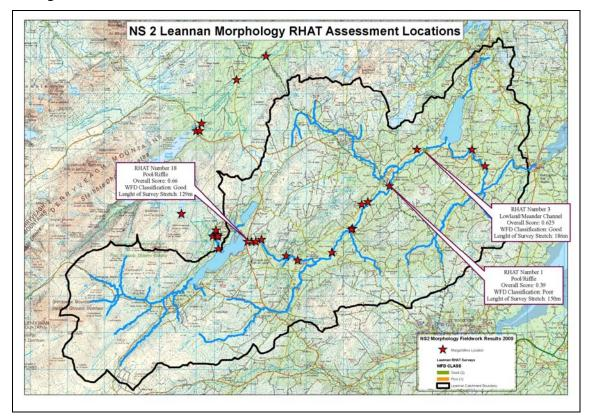



Figure 1 Morphology RHAT Assessment Locations

(The RHAT numbering system corresponds to the site code which may mean they are not sequential where a RHAT was not carried out at a particular site)

3.1 RHAT Survey Results

One RHAT survey was carried out in the Aughavaud catchment over a 620m survey stretch within the vicinity of the pearl mussel population. The results of these surveys can be found in the electronic appendix. This survey stretch was deemed to be at poor and is located at the lower end of the catchment was at Good status. All attributes scored low with no category scoring more that 2. This was due to the pressure from agriculture on the right bank with cattle access and trampling causing significant pressure. Also, the removal of bankside vegetation and dumping of construction and demolition waste on the left bank has led to siltation within the channel. This is further evident from the macrophyte growth which is found at the bridge (See Site 2 Photo 15 & 16)

Representative photographs from reach:



Details in relation to photographs are tabulated in Appendix 2.

3.1 Catchment Walkover Risk Assessment Results

A total of five sites were surveyed in the Aughavaud sub-basin catchment, with a risk assessment carried out at four of these sites (one stopping point). **Figure 2** outlines the stopping point location in addition to the High to Low Risk Assessment from the Catchment Walkover Risk Assessments. All sites surveyed were recorded as high risk. **Figure 3** outlines the percentage of sites classified at high risk together with the stopping point in the catchment.

The most common high risk categories identified were:

- Current riparian zone evident at 100% of high risk sites,
- Erosion evident at 75% of high risk sites,

The Current Riparian Zone category of the Catchment Walkover Risk Assessment slightly varies from the seven other categories or pressures. The Current Riparian Zone is not a pressure in itself; however the aspects listed in this category are the interceptors to the pressure and convey the extent or lack of buffer provided by the riparian zone. A high risk riparian zone indicates that the pressures acting on the river are more likely to have significant impact. For example the lack of fencing along a river stretch can lead to excessive trampling and/or poaching which in turn may lead to siltation within a pearl mussel habitat. The various categories and pressures listed in the Catchment Walkover Risk Assessment sheet were designed to assist the project in focussing the measures which will be needed to combat the pressure along its pathway, rather than removing a source which may not always be possible such as intensive agriculture. Recording the Riparian Zone in terms of its current performance as a buffer is important in this regard.

Current Riparian Zone has ten aspects as follows:

- Fencing
- Buffer
- Tree line at bank
- Tree line buffer
- Plantation with no buffer
- Urbanisation
- Flood Protection
- Marshy Land
- Landuse at bank
- Other Sources

Where one or any of these aspects is found to be the cause of significant impact to the riparian zone, or the channel along the stretch then this category may be assigned a high risk score. **Figure 2** outlines the percentage number of sites at High, Medium or Low risk. Locations where pressures were evident in the field which were not highlighted through the desk based assessment were also noted as stopping points. These points were not selected prior to fieldwork, they were opportunistic as the catchment drive through was taking place. The pie chart in Figure 2 indicates the percentage of stopping points also.

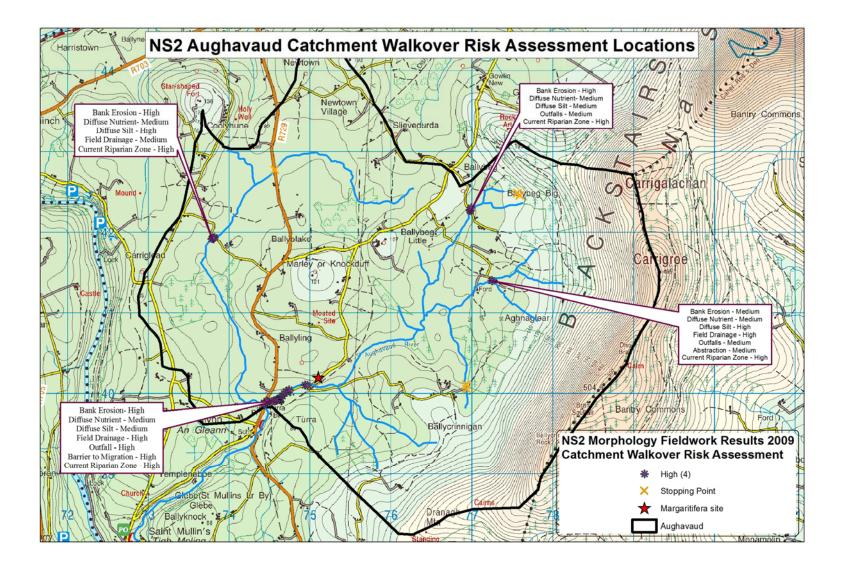
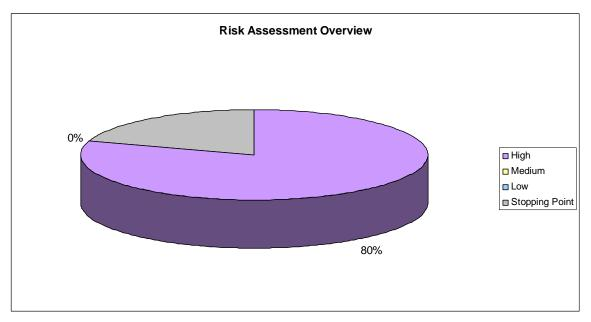


Figure 2 Location of Stopping points and Catchment Walkover Risk Assessments

Figure 3. Risk Assessment Overview



The break-down of pressure categories identified as high risk are outlined in Figure 3

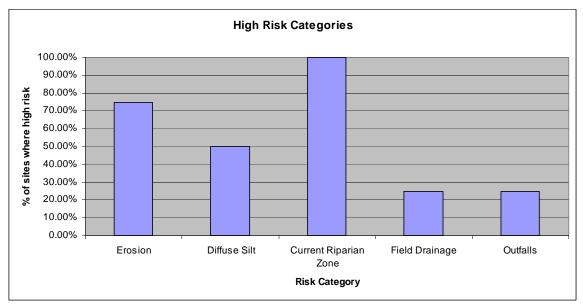


Figure 4. Breakdown of High Risk Categories

It is evident that the current riparian zone category is also a significant pressure within this catchment, however this pressure generally relates to how a poor riparian zone can intensify other pressures e.g. increased erosion from animal trampling caused by poor fencing. Quantitative statistics do not successfully display the pressures created by a poor riparian buffer as they are linked with other pressure categories. The main issues identified within this catchment which lead to a high risk riparian zone were:

- A lack of fencing on banks which are grazed, allowing animal trampling, increasing nutrient enrichment from animals being within or near the river channel, and silt from bare sediment on banks.
- A poor riparian buffer in areas where there is grazing or forestry on banks.

The main sources of erosion within the Aughavaud sub-basin catchment are land clearance, animal trampling and hard bank protection measures each of which were visible at three of the four high risk sites. The remaining sources of erosion evident at high risk sites are shown below.

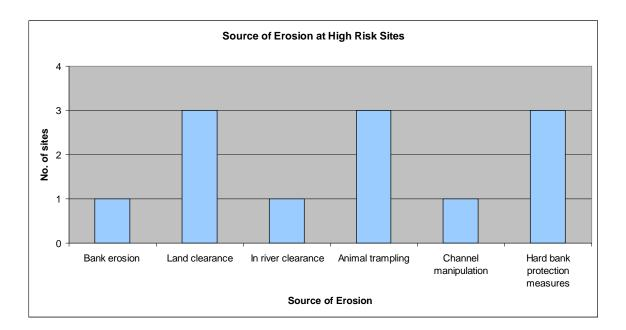


Figure 5 Source of Erosion at high risk sites

4.0 CONCLUSIONS

The Aughavaud sub-basin catchment appears to be in an over all poor condition from a morphological point of view largely due to the nature of the current riparian zone with high risk sites identified throughout the catchment including the upper reaches of the rivers.

The lack of effective riparian zone is intensifying pressures within the catchment, particularly in relation to fencing of agricultural land and a lack of a buffer on banks of agricultural or forestry land use. One risk assessment was undertaken in an area where Freshwater Pearl Mussel populations have been recorded, this site was considered high risk in terms of bank erosion, current riparian zone, field drainage and outfalls.

APPENDIX A

RHAT Field Sheet

River Name	Site Code		Da	ite	
1 = Low risk 5 = High risk					
Please circle applicable number					
PARKING	1	2	3	4	5
FENCES/BARRIERS	1	2	3	4	5
GROUND STABILITY	1	2	3	4	5
DENSE VEGETATION	1	2	3	4	5
BANK STEEPNESS OR STABILITY	1	2	3	4	5
RISK FROM ANIMALS	1	2	3	4	5
PHONE COVERAGE	1	2	3	4	5
Previous RHS/RAT/RHAT surveys - yea	ar and code				
Details of access					

RHAT (VERSION 2)

TRIBUTARY / MAIN CHANNEL*	
Site Identification	
River Name	Site Code
Nearest WFD site FF10	
Water Body ID	Start U / S or D / S*
First IGR	Last IGR
Bank surveyed from L / R / Both / in-Cha	nnel ^s
Desk-study notes	Field Notes
ACTION TO TAKE PRIOR TO FIELDWORK	River type
General overall shape of river Check weirs, impoundments etc. on catchment	Date
Floodplain connectivity and land use	Time
Expected river type	Surveyors
Rain last week	Weather conditions now
Estimated river width	Estimated river width (m) (average 3 readings)
Estimated survey length	
Riparian land cover(s)	Estimated survey length (m) (40 X wetted width)
River Agency designated?	Estimated river depth (m)
Other comments including geology - limestone / siliceous / peat*	Channel characteristics (e.g. different stream types on the reach)
RESULTS	Pressures
Hydromorph score	
WFD class	
	*Circle as appropriate
Photograph details include IGR or approximate	location
N.B. The survey length should be 40x the wetted width	with a minimal stretch of 160m but not exceeding 1km.

NS RHAT

AL AL	pacts	en e de		D	
River Name		Site Code		Da	
Feature		Tick if pre	sent, recor	d as E if > 3	30%
Resectioning		None	Left ba	ank 🔲	Right bank
Reinforcement		None	Left ba	^{ank}	Right bank
Embankments	NO*	LB 🔲 I	RB S	et back LB	SB RB
Culverts**		Y	/ N	1	Unknown*
Over deepening		Y	/ N	/	Unknown*
Wver widened		Y	/ N	1	Unknown*
Narrowing		Y	/ N	1	Unknown*
Fords**			Y	/ N	H-
		Major	/ Int	ermediate	/ Minor
Bridges**	NO*			and the second se	
Druges	NO-				
Weirs**	NO*				
Weirs** Fish Pass**	1.1.0	able. *			
Weirs** Fish Pass** Physical features of Deflectors / Jetties Navigation / Fishir Trashline present (h Other observation:	NO* NO*	e channels / Mid cl y/ Urban / Industi er / Buffer zone (LE rds - Pollution ind	ry / HEP 3m / RBm b licators - In	ack from w wertebrate	rater edge) rs*
Weirs** Fish Pass** Physical features of Deflectors / Jetties / Navigation / Fishir Trashline present (h Other observations Rhododendron / Hi Laurel/ Gunnera	NO* NO* or resource use if applic / Arterial drainage / Side ng / Recreation / Forestr neight m) above wate s - Invasives - Trees - Bin	e channels / Mid cl y/ Urban / Industi er / Buffer zone (LE rds - Pollution ind nese Knotweed / G	ry / HEP Bm / RBm b licators - In iiant hogwe	oack from w nvertebrate eed / Snowl	vater edge) es* berry / Cherry-
Weirs** Fish Pass** Physical features of Deflectors / Jetties / Navigation / Fishir Trashline present (h Other observation: Rhododendron / Hi Laurel/ Gunnera Sycamore / Beech / Holly	NO* NO* or resource use if applic / Arterial drainage / Side ng / Recreation / Forestr neight m) above wate s - Invasives - Trees - Bin imalayan Balsam / Japan	e channels / Mid cl y/ Urban / Industi er / Buffer zone (LE rds - Pollution ind nese Knotweed / G	ry / HEP Bm / RBm b licators - In iiant hogwe	oack from w nvertebrate eed / Snowl	vater edge) es* berry / Cherry-
Weirs** Fish Pass** Physical features of Deflectors / Jetties Navigation / Fishir Trashline present (h Other observation: Rhododendron / Hi Laurel/ Gunnera Sycamore / Beech / Holly Heron / Sand martin	NO* NO* or resource use if applic / Arterial drainage / Side ng / Recreation / Forestr neight m) above wate s - Invasives - Trees - Bin imalayan Balsam / Japan	e channels / Mid cl y/ Urban / Industi er / Buffer zone (LE rds - Pollution ind nese Knotweed / G lder / Willow / Birc rs / Kingfishers /	ry / HEP 3m / RBm b ficators - In iiant hogwe h / Hazel / I	oack from w nvertebrate eed / Snowl Hawthorn /	ater edge) es* berry / Cherry- Blackthorn /


RHAT RIVER HYDROMORPHOLOGY ASSESSMENT TECHNIQUE

River Name		Site Code	D	ate
f river in spate ignore 3 and not visible. Greyed boxes m				eature
	Bedrock	Cascade / Step-pool	Pool-riffle-glide	Lowland Meandering
1. Channel form and flow types	4		4	
2. Channel vegetation	4	4	4	
3. Substrate condition	4	4	4	
4. Barriers to continuity	4	4	4	
5. Bank structure & stability L+R	4	4	4	
6. Bank vegetation L+R	4	4	4	
7. Riparian land cover L+R	4	4	4	
8. Floodplain connectivity L+R	4	4	4	
TOTAL	32	32	32	32
Hydromorph Score *				
WFD class **				

* Hydromorph score - Assessment score = Maximum Possible score

** WFD Class > 0.8 = high >0.6 - 0.8 = good >0.4 - 0.6 = moderate >0.2 - 0.4 = poor < 0.2 = bad.

SHEET 5



APPENDIX 2

PHOTOGRAPHS

Photographs of site locations and catchment pressures on the Aughavaud River and tributaries 2009. All field work photographs can be found in the accompanying electronic appendix.

Overall Risk * uses the "one out all out" principle

Catchment	Photo	Bank	Diffuse	Diffuse	Field			Barriers to	Overall	Current Riparian	
Name	No.	Erosion	Nutrient	Silt	Drainage	Outfalls	Abstraction	Migration	Risk *	Zone	Pressure/Photo Detail
Aughavaud	1										Start of tributary, heavy shading
Aughavaud	2										Start of tributary looking upstream from road bridge
Aughavaud	1	High	Medium	Medium	High	High	Low	Medium	High	High	Incoming land drain from RB, unimproved grassland in foreground, improved grassland behind Downstream end of catchment, upstream end of survey stretch. A little ranunculus present at this
Aughavaud	2	High	Medium	Medium	High	High	Low	Medium	High	High	point.
Aughavaud	3	High	Medium	Medium	High	High	Low	Medium	High	High	Palm trees cut along road side and left on LB.
Aughavaud	4	High	Medium	Medium	High	High	Low	Medium	High	High	RB reinforcement along entire survey stretch.
Aughavaud	5	High	Medium	Medium	High	High	Low	Medium	High	High	RB reinforcement along entire survey stretch
5		5			5	5			5	5	Cattle fenced off from adjacent field where the
Aughavaud	6	High	Medium	Medium	High	High	Low	Medium	High	High	landuse is pasture. Set back only 4m.
											Indicates where channels are inflowing on LB when
Australia	7	الاعمام		Madiuma	الانعام	الاعمام	Loui		الاسلم	الاصلم	rain is high. Removal of trees will mean more silt
Aughavaud	1	High	Medium	Medium	High	High	Low	Medium	High	High	entering the system Appears yearlings from right bank have entered
											river, poaching RB, significantly disturbing in channel
	-										silt and macrophytes and then poached LB. Looks to
Aughavaud	8	High	Medium	Medium	High	High	Low	Medium	High	High	be recently fenced off.
											Tree has fallen in river causing a dam with pooling upstream, chute flow downstream with lots of debris
Aughavaud	9	High	Medium	Medium	High	High	Low	Medium	High	High	building up behind it.
Aughavaud	10	High	Medium	Medium	High	High	Low	Medium	High	High	Culverted pipe going under road and into stream
g											Possible extraction, small black pipe coming
Aughavaud	11	High	Medium	Medium	High	High	Low	Medium	High	High	through large concrete one and into river bed
Aughavaud	12	High	Medium	Medium	High	High	Low	Medium	High	High	Mature Island
Aughavaud	13	High	Medium	Medium	High	High	Low	Medium	High	High	Outfall to river
-		-			-	-			-	-	Embankment at downstream end of survey possible
Aughavaud	14	High	Medium	Medium	High	High	Low	Medium	High	High	from historic site clearance, dumping
Australia	45	الاعمام		Madiuma	الانعام	الاعمام	Loui		الاسلم	الاعلم	Tributary culverted under road and joining survey
Aughavaud	15	High	Medium	Medium	High	High	Low	Medium	High	High	stretch at upstream end of survey
Aughavaud	16	High	Medium	Medium	High	High	Low	Medium	High	High	Taken at bridge at upstream end of survey
Aughavaud	17	High	Medium	Medium	High	High	Low	Medium	High	High	Looking downstream from bridge
Aughavaud	18	High	Medium	Medium	High	High	Low	Medium	High	High	Barrier to migration, bridge apron structure
Aughavaud	19	High	Medium	Medium	High	High	Low	Medium	High	High	Storm water pumping station directly entering river,

											sewage fungus evident
Aughavaud	20	High	Medium	Medium	High	High	Low	Medium	High	High	Pumping Station for storm overflow
Aughavaud	1	High	Medium	Medium	Medium	Medium	Low	Medium	High	High	LB poaching, improved grassland downstream RB looking downstream poaching, improved
Aughavaud	2	High	Medium	Medium	Medium	Medium	Low	Medium	High	High	grassland
Aughavaud	3	High	Medium	Medium	Medium	Medium	Low	Medium	High	High	RB poaching, improved grassland downstream
Aughavaud	4	High	Medium	Medium	Medium	Medium	Low	Medium	High	High	Looking upstream of road bridge
Aughavaud	5	High	Medium	Medium	Medium	Medium	Low	Medium	High		Replanting
Aughavaud	6	High	Medium	Medium	Medium	Medium	Low	Medium	High		Clear felling
Aughavaud	1	Medium	Medium	High	Medium	Medium	Medium	Low	High	High	Downstream of bridge reinforced and straightened
Aughavaud	2	Medium	Medium	High	Medium	Medium	Medium	Low	High	High	Storm drain entering river Upstream of bridge on RB. Recently cleared by
Aughavaud	1	High	Medium	High	Medium	Low	Low	Low	High	High	digger on bank and in-channel
Aughavaud	2	High	Medium	High	Medium	Low	Low	Low	High	High	Upstream bordered by improved grassland
Aughavaud	3	High	Medium	High	Medium	Low	Low	Low	High	High	Looking downstream of bridge Incoming joining tributary. Some evidence of siltation
Aughavaud	4	High	Medium	High	Medium	Low	Low	Low	High	High	in it. Water stagnant at present On going land clearance, works right up to bank.
Aughavaud											(Diggers) Could not get parking to take photos

Appendix 3 – Catchment Walkover Risk Assessment Survey Sheet

Sheet 1: Catchment Walkovers	Version 1. 07/04/2009
Tributary/Main	Channel*
Site Identification	
River Name	Site Code
Water Body ID	Start U/S or D/S*
First site IGR	Last site IGR
Bank surveyed from L/R/In-channel*	
	· · · · · · · · · · · · · · · · · · ·
Photograph details include IGR or approximate loo	cation.
* Oslastas angeneratista	

Select as appropriate

Yes Source of Erosion Yes Bank erosion Land clearance Land clearance In river clearance In river clearance Arable ploughing Arable ploughing Ford Arable ploughing In river clearance Arable protection measures In river Other sources In riph Overall Risk High Oreration In riph Arable In riph Oreration In riph Overall Risk High	Medium Medium	Grid Ru	Grid Reference of specific pressure	No.of Photographs	Comments
f Erosion sion arance arance oughing ampling manipulation k protection measures urces urces urces grassland					
sion arance earance oughing ampling manipulation manipulation isk protection measures urces urces isk		Mon			
arance earance ughing ampling manipulation k protection measures urces urces urces grassland		ă,			
earance oughing ampling manipulation k protection measures urces urces urces urces grassland		ă.			
oughing ampling manipulation k protection measures urces urces urces grassland		×o,			
ampling manipulation k protection measures urces urces urces grassland		, , , , , , , , , , , , , , , , , , ,			
manipulation k protection measures urces urces utrient grassland		NO NO			
manipulation k protection measures urces urces isk utrient grassland		MOTO TO TAKE A T			
k protection measures urces utrient grassland		MO			
urces tisk utrient grassland		MO			
isk utrient grassland		NO.			
isk utrient grassland		, .			
utrient grassland		MO			
Diffuse Nutrient Arable Grazing Improved grassland Silage Forestry					
Diffuse Nutrient Arable Grazing Improved grassland Silage Forestry					
Diffuse Nutrient Arable Grazing Improved grassland Silage Forestry					
Arable Grazing Improved grassland Silage Forestry		•			
Grazing Improved grassland Silage Forestry					
Improved grassland Silage Forestry					
Silage Forestry					
Forestry					
Housing					
Industry and associated works					
Other sources					
Overall Risk High	Medium	Low			
	Г		-		
Diffuse Silt					
Arahla					
Grazing					
Over-orazing					
Improved arassland (Re-seeding)					
Forest					
Silage					
Industry					
Construction stages					
Housing					
Infillion					
Peat cutting					
Olarries					
Other sources					
Overall Risk High	Medium	Low			
	L .				

Net Net Net Net Net Controls Circut Tignitu Core I	Yes No nZone No No k 1 1 k 1 1 no buffer 1 1 k 1 1 k 1 1 k 1 1 k 1 1 k 1 1 k 1 1 k 1 1 k 1 1 k 1 1 k 1 1 k 1 1 k 1 1 k 1 1 k 1 1 k 1 1 k 1 1 k 1 1 k <t< th=""><th></th></t<>	
Define - <th>n Zone </th> <th></th>	n Zone	
k Image: Constraint of the second of the s	k Image: Constraint of the second of the s	
k Image: Constraint of the sector of the s	k ho buffer k k k ho buffer high high hedium high high high high high high high hig	
k k no buffer intercent k intercent k intercent k intercent k intercent ed intercent <td>k ho buffer ho b</td> <td></td>	k ho buffer ho b	
no buffer k k k k high Medium ed edo edo </td <td>no buffer in buffer k in buffer k in buffer k in buffer k in buffer in buffer in buffer ed in buffer in buffer in buffer ed in buffer in buffer in buffer</td> <td></td>	no buffer in buffer k in buffer k in buffer k in buffer k in buffer in buffer in buffer ed in buffer in buffer in buffer ed in buffer in buffer in buffer	
Ition Ition Ition and Ition Ition and Itiph Medium vices High Medium vices High Medium vinaged High Medium anaged High Medium inage Itiph Medium anaged High Medium inage Itiph Medium analoged High Medium analoged High Medium analoged High Medium vices High Medium on funger High Medium vices High Medium ons High Medium disk High Medium diss High Medium	k k High Medium ed histope v stope v stope perforated pipes) High Medium High Medium High Medium	
k High Medium High Medium ed high Medium ed high Medium ed high Medium ed high Medium ristore perforated pipes) high Medium ation High Medium high Med	k k high Medium High Medium ed histope v stope	
k High Medium ed Medium ed Medium ed Medium ed Medium ed Medium ed Medium figh Medium alges Medium alges Medium alges Medium alges Medium alges Medium figh Medium alges Medium figh Medium figh Medium figh Medium figh Medium	k High Medium ed Medium ed Nedium edium Nedium edium Nedium	
k High Medium ed Medium ed Medium ed Medium ed Medium in slope Medium v slope Medium r slope Medium in slope Medium r slope Medium in slope Medium	k High Medium ed High Medium ed Piston Image ed Piston Image fistope Piston Image fistope Piston Image fistope Piston Image ation High Medium ation High Medium	
High Medium ed Medium ed Medium ed Medium ed Medium ef Medium efion High efion Medium	High Medium ed Medium ed Medium ed Medium h slope Medium v slope Medium r slope Medium arges High Medium	
High Medium ed High Medium ed High Medium estope High Medium estope High Medium arges High Medium arges High Medium arges High Medium arges High Medium arton High Medium High High Medium ation High Medium	High Medium ed high Medium ed n n ih slope n n perforated pipes) high Medium riges n n arges n n ingh High Medium arges n n arges n n arges n n argun n n arges n n arges n n arges n n arges n n	
High Medium ed In blope in slope In blope perforated pipes) High diges High ation High Afibh Medium ation High Afibh Medium Afigh Medium Afigh Medium Afibh Medium Afibh Medium Afibh Medium	High Medium ed high Medium britorated pipes) Perforated pipes) High Medium riges High Medium atten High Medium	
ed h slope v slope perforated pipes) Perforated pipes) High Medium arges High Medium High Medium High Medium	ed h Slope v slope perforated pipes) perforated pipes) High Medium arges High Medium High Medium ation High Medium	
ed h Slope v Slope perforated pipes) high Medium arges High Medium high Medium High Medium	ed h slope v slope v slope berforated pipes) high Medium high Medium riges high Medium high Medium atges high Medium atges high Medium atter high Medium Att	
ed h slope v slope v slope herforated pipes) High Medium arges High Medium High Medium High Medium	ed hi slope in slope vislope high Medium vislope in slope	
ed h slope v slope perforated pipes) high Medium diges high Medium high Medium	ed h slope perforated pipes) perforated pipes) High Medium arges High Medium High Medium ation	
In stope to	In stope v slope v slope v slope v slope v slope v slope high Medium riges High Medium High Medium Attended by the high Medium attended by the high Medium attended by the high Medium v statement of the high Medium v s	
v sope perforated pipes) High Medium arges High Medium High Medium ation High Medium	v stope perforated pipes) High Medium arges High Medium High Medium High Medium	
Perforated pipes) High Medium arges High Medium Arges High Medium Medium Arges High Medium Argen High Medium Medium	Pertorated pipes) High Medium arges High Medium High Medium High Medium	
arges High Medium arges High Medium High Medium High Medium	Algh Medium Arges High Medium High Medium High Medium Ariton High Medium	
Arges High Medium Arges Arges Argen	High Medium arges High Medium High Medium High Medium	
High Medium arges High Medium High Medium ation High Medium	Arges High Medium arges High Medium High Medium High Medium ation Argun	
arges and an argum argum ation High Medium Afgh	arges and argum argum ation at	
Irges and a constraint of the second	arges arges High Medium High Medium High Medium	
arges arge	arges arge	
High Medium High Medium High Medium High Medium	High Medium High Medium Ation Ation	
High Medium High Medium ation High Medium	High Medium High Medium High Medium	
High Medium High Medium ation High Medium	High Medium Medium High Medium ation	
High Medium High Medium ation High Medium	High Medium Medium High Medium ation	
High Medium High Medium High Medium Ation High Medium	High Medium High Medium ation ation	
ation High Medium High Medium High Medium	High Medium ation	T
ation High Medium Medium High Medium	High Medium ation	
ation High Medium ation High Medium High Medium	ation High Medium	
ation High Medium ation High Medium High Medium	High Medium ation	
High Medium ation High Medium	High Medium ation	
ation ation High Medium	ation	
ation ation Addisord Addisor	Barriers to migration Culverts Bridge aprons Weirs	
High Medium	Culverts Bridge aprons Weirs	
High Medium	Bridge aprons	
High	Weits	
High		
ss	Stone weirs	
High Medium	Other sources	
High Medium		
High Medium		
	High Medium	